IN THE MATTER OF AN UNDER s. 78 TCPA 1990

BY DUDSBURY HOMES (SOUTHERN) LTD

FOR A MIXED USE DEVELOPMENT OF UP TO 1,700 DWELLINGS INCLUDING AFFORDABLE HOUSING AND CARE PROVISION; 10,000SQM OF EMPLOYMENT SPACE IN THE FORM OF A BUSINESS PARK; VILLAGE CENTRE WITH ASSOCIATED RETAIL, COMMERCIAL, COMMUNITY AND HEALTH FACILITIES; OPEN SPACE INCLUDING THE PROVISION OF SUITABLE ALTERNATIVE NATURAL GREEN SPACE (SANG); BIODIVERSITY ENHANCEMENTS; SOLAR ARRAY, AND NEW ROADS, ACCESS ARRANGEMENTS AND ASSOCIATED INFRASTRUCTURE (OUTLINE APPLICATION WITH ALL MATTERS RESERVED APART FROM ACCESS OFF HILLBURY ROAD)

AT: LAND TO THE SOUTH OF RINGWOOD ROAD, ALDERHOLT

APPEAL REF: APP/D1265/W/23/3336518

LPA REF: P/OUT/2023/01166

INDEX AND EXHIBIT TO THE

MAIN PROOF OF

CLLR GINA LOGAN

ON BEHALF OF ALDERHOLT PARISH COUNCIL

A RULE 6 PARTY

TAB	DOCUMENT DESCRIPTION	PAGE
1	Alderholt report - Overview and main findings v3 issue 200224	3
	final	

2	Alderholt Parish Council Response to Dorset Council Local Plan	30
	Volume 2 Section 18	
3	Consultation statement 240513	34
4	Record of Correspondence between Appellant and APC	120
5	Final comments application 2023-01166 24.4.2023	126
6	Protected and Conservation status bird species recorded along Ringwood Road	135
7	Comment from one resident affected by the proposed development taken from the LPA planning portal – stables	138
8	PlusBus Shuttle, Route & Timetable February 2024	139
9	Planning Numbers Wimborne from Dorset Council	140
10	Fordingbridge Town Council Planning Applications since 2020	143
11	Resident's e-mail re Ashford Road with photos	142
12	Received email regarding lack of Dementia Support in Alderholt	145
13	Letter from Simon Hoare MP	147

Alderholt and the East Dorset Local Plan Review









Report prepared by Jo Witherden BSc(Hons) DipTP DipUD MRTPI On behalf of Alderholt Parish Council

Version: Final version - 24 February 2020

Dorset Planning Consultant Ltd

Director: Jo Witherden BSc(Hons) DipTP DipUD MRTPI 8 Orchard Rise, Milborne St Andrew, Dorset DT11 oLL

telephone: 01258 837092 --- mobile: 07983 562036

Registered in England – 10086020



email: jo@dorsetplanning.co.uk --- website: www.dorsetplanningconsultant.co.uk

Contents

E	xecutive Summary (key conclusions)	1
1.	Alderholt	1
	Brief History	1
	Key Statistics – Housing and Population	2
	Key Statistics – Businesses and Employment	3
	Key Statistics – Local Facilities	4
	Key Statistics – Transport and Traffic	6
2.	The East Dorset Local Plan Review: Proposed development at Alderholt	7
3.	The Local Plan Review: Background and Strategy	9
	Housing and Employment Needs	9
	Strategic Objectives	9
	Proposals for Growth	12
4.	New Forest Local Plan	13
5.	Understanding likely Housing and Employment Needs at Alderholt	14
	Housing Needs Statistics	14
	Employment Needs Statistics	16
6.	Suggested housing locations	17
7.	The consequences of additional growth	19
8.	Alternative Strategies	21
	Release of Green Belt land	21
	New Town Locations in the wider Dorset area	23
^	Key conclusions	27

Executive Summary (key conclusions)

Alderholt is a comparatively large village, that is mainly a product of a major housing boom in the late c20th following the closure of the railway and installation of mains drainage. The significant increase in houses during this period has resulted in a dormitory settlement that is poorly served by roads or rail, and has no major employment or community facilities. It has far fewer facilities than Beaminster, a similar-sized town in West Dorset that has benefited from a much longer history.

The proposal put forward through the East Dorset Local Plan Review, which was to development at least 1,000 further dwellings in this location, is in complete contrast to the plan's stated strategic objectives. Alderholt appears to have been targeted on the basis that it has no Green Belt or AONB status (both designations run up to but do not cross the parish boundary). The level of housing proposed is completely disproportionate to (a) the settlement size, (b) its position in the settlement hierarchy (c) the housing needs of the local area which Alderholt serves. It is not balanced by any employment provision (which is particularly important given the unsustainable balance between local jobs and resident of employment age in the parish). The scale of growth proposed through the East Dorset Local Plan Review would bring Alderholt's population in line with many of the smaller towns across Dorset, but without the facilities those towns benefit from. Furthermore, there are obvious difficulties in creating a vibrant local centre for Alderholt, given that the existing facilities are scattered and the potential areas of growth do not readily coincide with a natural 'High Street', or attracting any significant level of employment.

There are other issues of concern relating to how the East Dorset Local Plan Review was prepared, and how the proposals have been assessed. There has been no meaningful discussion and cooperation with the adjoining local planning authority and service providers that is necessary to understand the cross-boundary consequences and infrastructure needs.

The sustainability appraisal that accompanied the first stage of the review fails to clearly identify and appropriately examine all reasonable alternative options. Furthermore, the area around Alderholt is particular sensitive in terms of indirect impacts on European sites, but this does not appear to have been fully recognised in the plans. The provision of a SANG needs to be identified and further consideration given as to whether the recreation and other impacts of development closest to the Dorset Heaths would be offset. Mitigation measures in respect of the River Avon SAC also do not appear to have been discussed to assess whether these are deliverable.

A more proportionate level of growth for Alderholt (taking into account the wider strategic need for Dorset), would be closer to 15 dwellings per annum (i.e. in the region of 225 dwellings over a 15 year period), accompanied by investment to support employment growth and improved sustainable transport links. There are already extant planning permissions that can deliver the majority of this housing growth, although they will only bring about limited affordable housing provision and no employment.

The decision by Dorset Council to stop work on the East Dorset Local Plan Review, in order to progress the production of a Dorset Local Plan by 2023, is to be welcomed. This will provide an opportunity for the future development of Alderholt to be more carefully examined, and hopefully for the evidence compiled as part of this report to be taken into account.

1. Alderholt

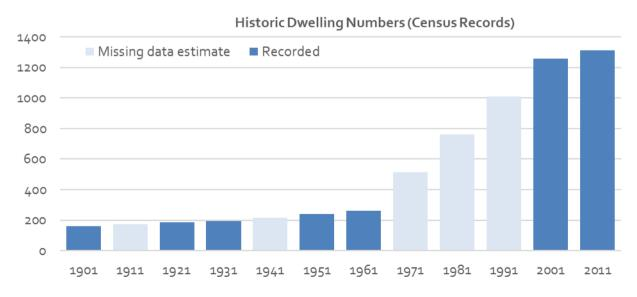
1.1. Alderholt lies within Dorset (in what was East Dorset District prior to the Local Government reorganisation in April 2019) close to the administrative boundary with Hampshire / New Forest. The nearest town is Fordingbridge, with its town centre approximately 4km away via the B3078. Verwood is approximately 7km (by road) and the conurbation and larger town of Salisbury about 20km distant.

Brief History

- 1.2. The main development of Alderholt as a village of any size dates back to the mid c19th when the main road connecting Cranborne with Fordingbridge was made up, and the Salisbury and District railway was built, running from Alderbury to West Moors. The station in Alderholt opened in the 1870s.
- **1.3.** Census records¹ indicate that the population of the village was reasonably stable at around 700 persons in the first part of the 20th century. The limited size of the village before World War II is



reflected in its lack of any Listed buildings within the village envelope. The railway closed in the mid-1960s, following which there was a period of further growth (particular with the installation of mains drainage in the 1970s).



http://www.visionofbritain.org.uk/unit/10447550/cube/TOT_POP

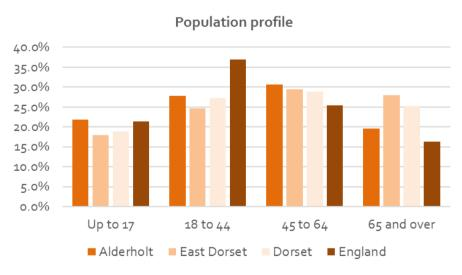
1.4. More recently, monitoring records from the beginning of this century² suggest that recently building rates have been around 3 to 4 dwellings per annum.



Key Statistics – Housing and Population

1.5. According to the 2011 Census, Alderholt (the parish) had a usual resident population of 3,171 people, living in 1,263 households (with a total dwelling stock of 1,311 homes). Its 2016 population is estimated at around 3,159 persons. It is a large village, and its population size is comparable to the small town of Beaminster in West Dorset and Lytchett Matravers in Purbeck (both of which are within a 10% variance), and also with Lyme Regis and Wool in West Dorset, and Stalbridge in North Dorset (all within a 20% variance).





Verwood (which also has a similarly young age profile) but much less than nearby Fordingbridge (£373,150), Ringwood (£422,750) and Cranborne (£463,000).

Based on previous monitoring records published by Dorset County Council up to 2014, and monitoring records since 2015 supplied by East Dorset District Council - completions data for 2018/19 was not available at the time of writing this report.

³ As recorded on the Land Registry Records January 2014- December 2018 and correlated with Zoopla averages

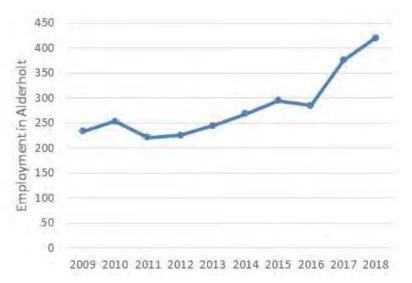
1.7. This finding also correlates with the typical household size, with a generally higher proportion of family households (with dependent children – these make up about 31% of all households compared to the Dorset average of just under 24%), and far fewer one-person households (making up just under 20% of all households, compared the Dorset average of nearly 30%). About three out of four homes (77%) have 3 or more bedrooms, and three out of five (62%) are detached properties. There are very few bedsits and one-bedroom properties (about one in 50 homes) or flats (less than 3% of all homes). This shows a housing stock that leans more towards detached family-sized homes than the Dorset average, reinforcing the picture that the homes are comparatively more affordable to families than those closer to the conurbation or in one of the more historic settlements.

Key Statistics – Businesses and Employment

1.8. Statistics drawn from the Business Register and Employment Surveys (2009 – 2018) show on average about 270 people in employment based in or around Alderholt⁴. There has been a

steady increase over this time (of about 20 jobs/year), with the latest figures showing a more marked rise in total employment. The main sectors being retail and, to a lesser extent, construction and education.

1.9. The 2011 census, which recorded a working population of 1,619 adults at that time, indicated that 223 people (14% of the working population) worked from home and a further 84 worked within 2km of home



(therefore likely to be based in the parish) – just under 1 in 5 (19%) working locally. A further 168 had no fixed commute (likely to be travelling from home to different customers). The remaining 1,312 working residents were commuting regularly, with 3 out of 5 of those commuters travelling more than 20km to work. The approximate ratio of local jobs:workers is around 1:4.3, compared to 1.21 across East Dorset and 1:1.1 across Dorset as a whole.

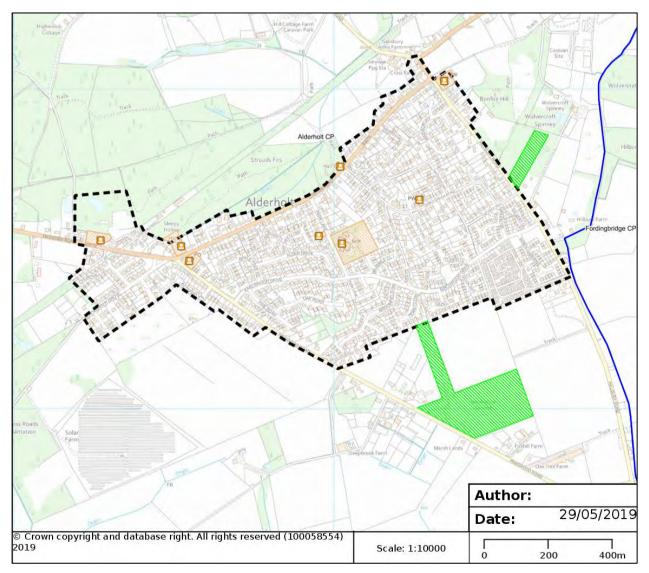
1.10. The 2019 household survey received responses from 197 households with at least 1 working adult (with a total of 356 adults in work). Of these, less than 1 in 5 (17%) worked in Alderholt, of which just under half worked from home – slightly less than the 2011 Census results. The commuting workforce is split between a wide number of different destinations, the most common being Fordingbridge (10% of the workforce), Bournemouth (9%), Ringwood (8%), Salisbury (8%) and Southampton (6%). By far the main mode of transport was the car, with more than 4 out of 5 workers (82%) driving to their workplace, with very few lift-sharing or using public transport.

⁴ The data is based on the ward boundary which is comparable with the parish

- **1.11.** It is difficult to identify any major employers in the parish. Based on business rates the largest businesses operating locally (excluding those providing not-for-profit community facilities such as the First School) are:
 - Wolvercroft World Of Plants, Fordingbridge Road
 - Co-operative Stores, Ringwood Road
 - The Churchill Arms, Daggons Road
 - Hill Cottage Farm (Caravan Site), Sandleheath Road
 - Lake Farm (Country and Fishing Holidays), Cheaters Lane

Key Statistics – Local Facilities

1.12. The village has a modest range of local facilities. It has a village hall and another smaller venue (reading room), a local convenience store and post office (run by the Co-op), a first school (with pre-school), an out-reach branch of the Fordingbridge surgery, a pub and two places of worship. Most of these facilities are located on or close to the B3078 road that runs along the northern side of the village. The first school (St James) and branch surgery (of the Fordingbridge clinic) are on Park Lane, which runs south from the B3078. The main recreation ground is on land to the south of the village.

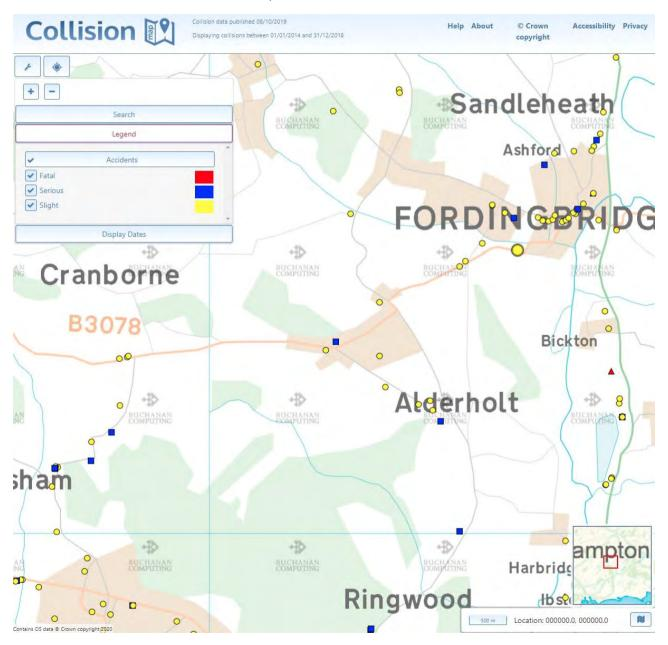


- 1.13. In terms of education, the first school feeds into the middle school in Cranborne and Queen Elizabeth Upper School in Wimborne. A household survey undertaken in 2017 suggests that about a third of school-aged children are opting into the Hampshire school system. Some of the closest services are provided by Hampshire for example, there are no local household recycling centres, the nearest being Somerley. The 2019 household survey also showed that about 2 in 5 (40%) of families with children aged between 5 to 15 used the local school, very few said they were actively 'going elsewhere', which suggests that the local school is well used.
- 1.14. The 2019 household survey looked into how frequently local residents used the local facilities. The local shop (Co-op) was regularly used (i.e. at least weekly or more frequently) by 4 in 5 (81%) of households. However it was also clear that the 'main' shop is anywhere but Alderholt. Alderholt featured as the first choice for a main food shop location in less than 3% of the total responses, and was only mentioned in the 'top three' by about 1 in 14 households. The survey also showed that the recreation ground is valued, as it is typically used at least weekly by about 1 in 4 households (23%). The doctor's surgery had the highest proportion of households saying that they 'generally go elsewhere (about 1 in 6 responses (17%)), which may be due to the limited opening times of the branch surgery (11:30 to 1pm) or could simply be simply patient preference. In terms of facilities or services that local residents consider to be needed, after improved bus services (which was the top priority), the next most mentioned requirement was in relation to shops / cafes / restaurants, followed by a doctor's surgery.
- **1.15.** In comparison, Beaminster, a small town of similar size, was assessed as part of a joint retail study in 2018⁵, with the following findings noted:
 - > 5 convenience units, comprising a Co-op, 2 bakers, a butchers and greengrocers
 - > 15 comparison units, dominated by independent retailers and including a chemists, a general furniture stores and a DIY / home improvements store
 - > 18 service outlets, spanning retail services (mainly health and beauty), finance and business (property) and more limited leisure (food and drink).
 - > The last remaining bank was noted as having closed in 2012, which could impact on the centre's ongoing vitality and viability
 - > Only 1 vacant unit
 - > Attractive, high quality environment
 - > Adequate accessibility (recognising the need for more pedestrian crossings in the centre and improved public transport)

https://www.dorsetcouncil.gov.uk/planning-buildings-land/planning-policy/north-dorset/local-plan-review/pdfs/north-dorset-local-plan-review/evidence-base/final-report-20.03.18-v2.pdf

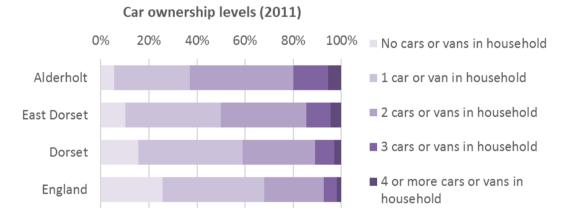
Key Statistics - Transport and Traffic

- **1.16.** There are no main roads (trunk roads or A-class roads) in the parish. The only B-class road is the B₃078 that runs east to west from the New Forest passing through Fordingbridge, through Alderholt and onto Cranborne, and then heading south towards Wimborne Minster. It follows a slightly longer and much more winding alternative to the parallel A₃1 to the south. When asked which way people travel to Salisbury or to Ringwood, it is clear that there is a dispersed pattern of travel (for example, 57% of those travelling to Salisbury go via Fordingbridge, and 43% via Rockbourne).
- 1.17. There are a number of pinch-points and bends created by the historic nature of the local roads, but according to the recorded accident level is relatively low, with one serious accident recorded on Station Road (in 2014) and several on Harbridge Drove to the south of the village. The data may well under-report the actual number of accidents (the 2019 household survey responses suggests that there should have been at least 25 incidents reported by local residents and over 100 incidents that were not reported).



6 | P a g e

- **1.18.** There are no railways in or close to the parish Alderholt is almost as far from a railway as any other location in Dorset could be, with the closest (Salisbury, Christchurch or Bournemouth) all being about 30 minutes' drive. The 2019 household survey identified very few residents (3) who commute by train (primarily to London) for work.
- 1.19. There are also no commercially run bus routes connecting to Alderholt. Dorset Community Transport runs the only bus service (service 97) which operates just three days a week (Tuesdays, Wednesdays and Fridays) from around 9:30am to 2:30pm travelling between Ringwood, Verwood, Cranborne, Alderholt and Fordingbridge. Funding for the 97 is only known on a year to year basis. The 2019 survey showed that only 1 in about 350 workers used the bus service to get to and from their workplace (and this was in a household where there were already 3 other people commuting by car).
- **1.20.** On this basis it is fair to say that the public transport offer is extremely poor. Improvements to the local bus service was the number one top priority for local residents, by far exceeding (by a factor of at least 2) any other option.
- **1.21.** Given the poor public transport, it is also no surprise that (according to the 2011 Census) nearly two in three households (63%) had 2 or more cars (compared to the Dorset average of 41% and twice the England average of 32%) and very few (less than 6%) did not have a car or van.



2. The East Dorset Local Plan Review: Proposed development at Alderholt

- 2.1. Section 5.4.2 of the Options Stage Local Plan Review deals specifically with Alderholt. It does not include any detailed consideration of the size or nature of Alderholt or relationship with the surrounding area (other than referencing that it is a village on the county boundary, with the main area for shops around Charing Cross, only one public school (a First school) and recreation ground. There is no mention of its size, employment or any other existing facilities (such as the community hall, pub, churches and branch surgery).
- 2.2. Draft Policy 5.28 of the Local Plan Review reads as follows:

Housing options - Alderholt

Land to the south and west of Alderholt is considered suitable for housing development to provide a minimum of 1000 dwellings.

Development of land in this area will include, but is not limited to, the following sites:

- land south east of the village adjoining Hillbury Rd
- land at north of Ringwood Road
- land at Cromwell Cottage
- land south of Ringwood Road
- land adjacent to Blackwater Grove
- land at Pug's Fields and Crossroads
- Pug's Plantation
- The Oaks Daggons Road
- rear of Pittswood, Daggons Road

Development of the site is likely to be subject to the following criteria:

- Creation of high quality residential development, of a density and design appropriate to a more rural location;
- Up to 50% affordable housing in line with Policy 4.17;
- Contributions toward heathland mitigation in accordance with policy 4.2;
- Development of a flood mitigation strategy as appropriate;
- Contributions toward and physical provision of transport infrastructure in line with policy 3.12;
- Contributions to, or provision of additional retail, health and community facilities;
- Contributions to education provision; and
- Contributions to open space in accordance with policy 4.30.
- **2.3.** There is little detail on the quantum of infrastructure and facilities that a development of this size will need. The supporting text includes references to the following:
 - > the impact on education provision has yet to be fully assessed but will be an important consideration
 - > transport modelling work has yet to be completed
 - > initial discussions with the Clinical Commissioning Group have indicated interest in creating a full time surgery in the village based on this level of housing growth
 - > whilst the focus for future retail development in the district are around the town and district centres, smaller scale provision may be considered
 - in addition to SANG provision new development will need to provide open space provision in accordance with the standards set out in the Local Plan and based on the level of provision locally
- **2.4.** No reference is made to the need for community venues, indoor sports provision, wider healthcare and social services needs etc... Furthermore, no reference is made to the need to mitigate the impacts of increase sewage within the River Avon catchment (which Alderholt falls within as sewage from Alderholt flows into the sewage treatment works in Fordingbridge).

3. The Local Plan Review: Background and Strategy

Housing and Employment Needs

- 3.1. The housing need identified in the Local Plan Review is based on the new (2018) Government methodology (with a 40% cap applied to the uplift for affordability), giving a target of 442 dwellings per annum across East Dorset. This is about 15% higher than the previously assessed housing need (385 dwellings per annum)⁶. The review acknowledges that an update to the Strategic Housing Market Assessment is planned and should be published shortly.
- 3.2. The last employment land review conducted⁷ was undertaken more than 10 years previously to inform the Core Strategy preparation. Only Stage 1 of the review was completed (a stocktake of the existing situation, including an initial assessment of the 'fitness for purpose' of existing allocated employment sites) and therefore there was no consequential review of the scale and nature of likely demand. The subsequent Dorset-wide workspace strategy⁸ in 2016 does not specify requirements for East Dorset but looks instead more strategically at the eastern and western parts of Dorset (aligning with the housing market areas, with Eastern Dorset including the conurbation and adjoining districts). The study concluded that, even allowing for growth and flexibility, there is a sufficient quantity of employment land of the right type, in the right location and suitably available to meet the needs of the market over the study period to 2033. *Eastern Dorset: Requirement = 223ha (inc 20% Flexibility) vs Existing Supply = 276ha*. Existing employment sites were identified at
 - Ferndown (the Ferndown and Uddens Industrial Estates) (the ELR identified 30ha available at Blunts Farm and 8ha available East of Cobham Road),
 - Wimborne (the Brook Road, Riverside and Stone Lane Industrial Estates) (the ELR identified 2ha available at Brook Road Flight's North Area),
 - Verwood (Ebblake Industrial Estate) (the ELR identified 1ha available),
 - West Moors (Gundrymoor Industrial Estate),
 - Sturminster Marshall (Bailie Gate) (the ELR identified 3ha available) and
 - Three Legged Cross (Woolsbridge Industrial Estate (the ELR identified 13ha available) –
 also in easy reach of St Leonards and St Ives)

Strategic Objectives

3.3. The Local Plan Vision is set out in the Options report is based on 7 Strategic Objectives, which are supposed to link to the policies and site allocations which help achieve them.

9 | P a g e 14

⁶ 2015 Strategic Housing Market Assessment https://www.dorsetcouncil.gov.uk/planning-buildings-land/planning-policy/joint-planning-policy-work/pdfs/shma/2015/east-dorset-summary-report.pdf

Ohristchurch and East Dorset Local Plan Review (undated but estimated as 2007)
https://www.dorsetforyou.gov.uk/planning-buildings-land/planning-policy/east-dorset/local-development-framework/evidence-base-studies/christchurch-and-east-dorset-employment-land-review.aspx

Bournemouth, Dorset and Poole Workspace Strategy and Study (2016)
https://www.dorsetforyou.gov.uk/planning-buildings-land/planning-policy/joint-planning-policy-work/bournemouth-dorset-and-poole-workspace-strategy-and-study.aspx

		Table 1. Strategic Objectives
	Strategic Objective	How
1	To manage and safeguard the natural environment of East Dorset	 Retain and protect the Green Belt except for strategic release of land to provide new housing Protect the Cranborne Chase and West Wiltshire Downs Area of Outstanding Natural Beauty Avoid Impact on or close to designated sites Provide new greenspace and biodiversity enhancements
2	To maintain and improve the character of the towns and villages, and to create vibrant local centres	 Develop clear hierarchy of centres with town and district centres in Wimborne, Ferndown, Verwood, West Moors and West Parley Protect heritage assets Create a sense of place with landscape features and open spaces
3	To adapt to the challenges of Climate Change	 Support more sustainable patterns of development in accessible locations, Incorporate carbon reduction, water, and energy efficiency measures Avoid areas at risk of flooding
4	To enable the mixed economy of East Dorset to grow, and to develop new employment sectors	 Provide a range of employment sites on key sites across the area to meeting the needs of the local and subregional economy Support agriculture and horticulture and rural farm diversification in appropriate locations near key rural settlements Protect key environmental features which attract tourism, including the AONB and the Dorset Heaths
5	To deliver a suitable, affordable and sustainable range of housing to provide for local needs	 Provide sufficient housing to address local needs, whilst maintaining the character of local communities. New housing growth will be allowed in more rural settlements to sustain local communities and services.
6	To reduce the need for people to travel and to have more travel choices	 Locate development in the most accessible locations, focused on prime transport corridors and town centres, either close to existing facilities, or where good transport links exist to such facilities. Develop new green infrastructure including footpaths, cycleways and bridleways to allow people to enjoy recreation without the need to travel by car.
7	To help our communities to thrive and help people support each other	 The focus for commercial, retail and community facilities will be in the main town centres of Wimborne, Ferndown and Verwood, with district centres and villages playing a supporting role New facilities and services will be developed alongside the new neighbourhoods

3.4. The Local Plan Review includes the identification of the settlement hierarchy in draft Policy 3.2. This lists 6 separate tiers, from main settlements through to hamlets. It is the main

10 | P a g e

settlements of Wimborne Minster, Ferndown and West Parley, Verwood and Corfe Mullet that are intended to be the "major focus" for all types of development at the top of the spatial hierarchy. District and Suburban Centres are then listed as appropriate for development (including employment at West Moors). Rural Service Centres are the fourth tier and are intended to be "the main providers for the rural areas where plan led residential development and infill within the settlement boundary will be allowed of a scale that reinforces their role as providers of community, leisure and retail facilities to support the village and adjacent communities". Alderholt is listed within this category alongside Cranborne, Sixpenny Handley, Sturminster Marshall and Three Legged Cross. More limited growth "that supports the role of the settlement as a provider of services to its home community" is proposed for the remaining villages.

3.5. The strategy for the rural settlements is a change from the previous plan, and is explained in paragraph 5.4.1.2 as follows: "The rural settlements of East Dorset have historically been subject to very restrictive planning policies, and consequently very little development over the past 30 years. Whilst the overall strategy of the plan remains to focus development at the main towns in East Dorset, there is a growing recognition that rural villages need some new growth and development in order to at least sustain rural services and shops, and to provide a suitable range of housing to meet local needs."

Table 2. Settlement Hierarchy

	Hierarchy	Named settlements	Strategy
1	Main settlement	 Wimborne Minster, Ferndown and West Parley, Verwood, Corfe Mullen 	To provide the major focus for community, cultural, leisure, retail, utility, employment and residential development.
2	District Centres	– West Moors	To provide for smaller scale community, cultural, leisure, retail, employment and residential development
3	Suburban Centres	Colehill,St Leonards and St Ives	To provide for some residential development along with community, leisure and retail facilities to meet day to day needs within the existing urban areas.
4	Rural Service Centres	 Alderholt, Cranborne, Sixpenny Handley, Sturminster Marshall, Three Legged Cross 	Main providers for the rural areas of a scale that reinforces their role as providers of community, leisure and retail facilities to support the village and adjacent communities.
5	Villages	Edmondsham, Furzehill, Gaunts Common, Gussage All Saints, Gussage St Michael, Hinton Martell, Holt etc	Development will be allowed that supports the role of the settlement as a provider of services to its home community
6	Hamlets	All other settlements	Only development that is functionally required to be in the rural area

Proposals for Growth

- **3.6.** Draft Policy 3.4 of the Local Plan Options is based on providing 8,854 new homes over the 20 year period from 2013 (442 dwellings per annum), with 2,396 of these provided through existing allocated sites, and a further 2,527 of these on newly identified sites. The previous allocations were at Corfe Mullen, Wimborne/Colehill, Ferndown/West Parley and Verwood. The majority (1,405) of the new site allocations are proposed to be at the rural service centres, of which the main provision would be at Alderholt (at least 1,000).
- **3.7.** Draft Policies 3.6 and 4.31 deal with the provision of employment land. The policies identify the employment sites to be retained and how a further 46ha additional employment land will be provided. The additional sites comprise:
 - > the addition of Blunts Farm near to the Ferndown and Uddens Industrial Estates, Ferndown – a 30ha allocation which is intended to provide a 'strategic higher quality site' to attract 'higher order' uses
 - > additional 13ha allocation at the Woolsbridge Industrial Estate, sited between Three Legged Cross and St Leonards and St Ives
 - > additional 3ha allocation at Bailie Gate, Sturminster Marshall
- 3.8. In paragraph 4.6.6 of the Options report, it is noted that "Rural areas only provide limited employment opportunities and shopping facilities. There is a requirement for key rural centres such as Sturminster Marshall, Sixpenny Handley, Cranborne and Alderholt to maintain and possibly expand existing employment, shops and facilities to reduce the need to travel. Nevertheless it is unrealistic to believe that sufficient facilities can be provided in these small settlements to avoid trips to other centres in the area. However, the rise of the Internet now enables rural communities to access goods and services by different means."
- 3.9. Taking into account the proposals for growth and settlement hierarchy and constraints, the following table provides a useful overview for comparison purposes. It includes data on the number of dwellings (based on the 2011 census records for the relevant parish), allocations (as set out in the 2014 and options review) and what level of growth this suggests (not accounting for infill development opportunities). It also records key constraints (Green Belt and AONB) and employment opportunities within easy reach. For ease of reference Wimborne and Colehill are treated together as a single settlement, as are Ferndown and West Parley.

Table 3. Local Plan Growth options comparison

C T							,	
Settlement	Tier	2011 parish	2014 Core	2017 LPR	% growth	GB	AO	Employ-
		household	Strategy	Options	comparison		NB	ment
Ferndown /	1	11,141	660	580	11.7%	Υ		1 major site +
West Parley			(+100) ^A					3oha growth
Verwood	1	6,743	295	85	5.6%	Υ		1 major site
Wimborne	1	14,751	1,260	0	8.5%	Υ		3 smaller
and Colehill								sites
Corfe Mullen	1	10,140	250	235 (-112) ^B	8.1%	Υ		n/a
West Moors	2	4,290	0	170	4.5%	Υ		1 smaller site
St Leonards	3	3,472	0 (+210) ^C	0	6.0%	Υ		1 major site
and St Ives								(at TLC)
Alderholt	4	1,366	0	1,000	73.2%			n/a
Sturminster	4	822	0	250	30.4%	Υ		1 smaller site
Marshall								+ 3ha growth

12 | P a g e **17**

Three Legg-	4	(in	0	0	0.0%	Υ		1 major site +
ed Cross		Verwood)						13ha growth
Sixpenny	4	378	0	120	31.7%		Υ	n/a
Handley								
Cranborne	4	332	0	35	10.5%		Υ	n/a

^A Earlier LP allocation at Green Worlds, Ringwood Road

3.10. What this data clear shows is the disproportionate level of growth proposed for Alderholt compared to its position in the settlement hierarchy, the resulting massive expansion of the population (a 73% increase, far higher than any other settlement), and the lack of any consideration of employment balance.

4. New Forest Local Plan

- 4.1. The review of the New Forest Local Plan was well underway at the time the East Dorset Plan was out for consultation, with beginning its examination and hearings in June 2019. The Inspectors have identified that Main Modifications are necessary in order for the Local Plan 2016-2026 Part 1 to be found 'sound', and the consultation on these closes on 31 January 2020.
- **4.2.** Fordingbridge is a town and in the top tier of the spatial hierarchy of settlements with some 2,896 dwellings (2011). It lies approximately 2km east of Alderholt and is closer than Verwood or the conurbation. The new Local Plan, if approved, proposes a further 1,015 dwellings (which would increase the town by about a third).

Table 4. Fordingbridge growth options

,	Land north of Station Road, Ashford, west of Fordingbridge	Residential development of at least 140 homes and public open space
Policy SS ₁₇	Land at Whitsbury Road, north- west of Fordingbridge	Residential development of at least 330 homes and open space (in addition to the 145 homes already permitted within the site boundary east of Whitsbury Road)
	Land at Burgate, north of Fordingbridge	Residential-led mixed use development comprising at least 400 homes and public open space, employment and local shopping and service facilities (subject to demand)

4.3. The New Forest Local Plan Review was accompanied by a Business Needs and Commercial Property Market Assessment which was published in 20179. This concluded that there is just under 10 years of employment land supply in the New Forest District Council area and as such it would be appropriate to allow some employment land to be brought forward as mixed-use

13 | P a g e 18

_

B reduction as school not relocating

^C on the St Leonards Hospital site ref 3/14/0871/FUL

New Forest District Council and New Forest National Park Authority Business Needs and Commercial Property Market Assessment (2017) <a href="http://forms.newforest.gov.uk/ufsatc/form_docs/Policy/Evidence%20Base/EC%20-%20Economy/o1%20Submission%20Documents/ECo1%20Business%20Needs%20and%20Commercial%20Property%20Market%20Assessment%20Chilmark%20Consulting%202017.pdf?ufsReturnURL=https%3A%2F%2Fforms.newforest.gov.uk%3A443%2Fufsatc%2Fufsreturn%3Febz%3D1_1552396373670

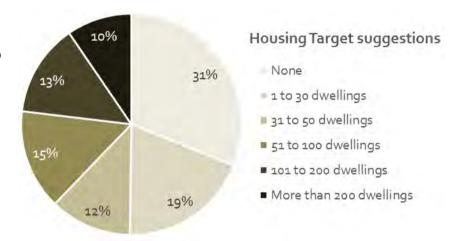
schemes. The release of the Ashford Works site in Fordingbridge for alternative uses was also suggested.

4.4. There is no mention in the Local Plan review of adjoining areas and towns and the influence these have had on any strategy. In the New Forest's Duty to Cooperate statement the response from East Dorset District Council acknowledges that there are a number of sites around Alderholt which were being actively considered which they were discussing with the NFDC officers "as there may be links to any development you propose at Fordingbridge". There is no specific reference to the outcomes of such discussions. This is critical for issues such as traffic and also for sewage treatment (and potential adverse impacts in relation to the River Avon Special Area of Conservation – for which the sites in Fordingbridge are required to achieve phosphate neutrality in relation to wastewater discharge and drainage run-off).

5. Understanding likely Housing and Employment Needs at Alderholt

Housing Needs Statistics

5.1. Alderholt Parish Council undertook a household survey in March / April 2017. A total of 460 responses were received, representing just over one third of all households in the parish. A further household survey was undertaken in Summer 2019, achieving a similar level of response.



5.2. The 2017 survey results showed that local residents are

not wholly opposed to further housing development, with responses relatively evenly split between those who felt the village should have more housing, and those that disagreed. When quizzed in terms of overall numbers, about half suggesting at least 30 dwellings over the next 15 years, but only a small proportion (10%) consider that over 200 dwellings would be appropriate. This would suggest that a target between 31 to 50 dwellings would have local support, but above that could well be strongly resisted. There was also strong support for low cost affordable housing to buy, particularly family homes (and semi-detach / detached). There was also general support for more employment workplaces in the village to accompany any housing.

- **5.3.** When asked about what was important for Alderholt's future (key issues / priorities) common responses in the 2017 household survey were:
 - the need to retain the village feel of Alderholt in its rural setting,
 - that development should be well designed and generally small scale (not large housing estates) and include enough parking for likely car ownership levels,
 - the need for workplaces in the village to help reduce the level of commuting,

14 | P a g e 19

- the affordability of homes (for those who have grown up in the village but are struggling to get onto the housing ladder),
- the importance of better infrastructure, especially the road network into and out of the village, and public transport.
- 5.4. The 2019 household survey took the opportunity to examine local needs in more depth. Residents were asked if someone in their home, or immediate family living away, would be likely to require an affordable home in the Alderholt area in the next 10 years. From the 420 households who responded (which was about a third of all households in the parish), there was a need for 77 affordable homes identified (20 to rent, 47 to buy and 10 intermediate / shared equity). Only 4 of the households responding to the survey said that they were already on the Dorset Council affordable housing register. On this basis, whilst it would be reasonable to assume that the actual demand is likely to be significantly higher (taking into account the response rate), it is possible that some of the need apparent form the survey includes households who could potentially access housing on the open market or choose to locate outside of the area, as well as an element of double counting.
- 5.5. Dorset Council's Housing Register (June 2019) identified just 8 households who would qualify for an affordable home, of which 7 were already living in the village. The main need was to rented housing.

Dorset Council Housing Register	Affordable / Social Rented Intermedi -dwellings needed ownersh						affordab dwellings	
	1bed	2bed	3bed	4+bed	1bed	2bed	3bed	4+bed
Currently living in Alderholt	2	1	0	3	1	0	0	0
Living elsewhere but have local connection to Alderholt	1	0	0	0	0	0	0	0
No local connection but requested Alderholt	0	0	0	0	0	0	0	0

- 5.6. The latest household growth projections for East Dorset (from the 2014-based Government statistics) indicate a likely increase in households of 316 households per annum over the period 2019-2029. Government guidance proposes a standard method for calculating housing need targets based on these projections, taking into account affordability levels. The most recent median workplace-based affordability ratios (12.00 for 2018) would result in an affordability adjustment factor of 1.50, giving an annual requirement of 474 dwellings per annum across the 'old' East Dorset area. Using a simple pro-rata basis for apportioning this need across the area (based on Alderholt having just over 3.5% of the total population) would suggest a figure of 16 17 dwellings per annum would be a proportionate level of growth.
- 5.7. Looking wider still, at the new Dorset Council area, a similar calculation results in an annual requirement of 1,578 dwellings per annum. More recent communications from Dorset Council suggest that they are anticipating a need for around 1,800 dwellings per annum (which would equate to 15-16 dwellings per annum for Alderholt).
- **5.8.** There are no obvious local factors that would suggest an upward adjustment is necessary above that suggested by Alderholt's pro-rata 'share' of the strategic housing need.

- House price affordability is already factored into the calculation of the base-line figure, and as outlined in the introduction, house prices are if anything more affordable than in other settlements in the general vicinity. Whilst there is apparent demand for more affordable housing than shown by the housing register, further research is needed to quantify this, as it is not demonstrated through the housing register.
- There is no basis in terms of economic need for increasing housing numbers in this location, given the lack of existing local employment and poor public transport connections to job opportunities further afield.
- There is no infrastructure basis for increasing housing numbers in this location, as most of the key facilities are in the larger towns and there is no indication of any significant infrastructure investment planned in the area.
- Historically over the last 100 years the build rate has averaged around 11 dwellings per annum (with a slight dip in recent years) so an increase to 13 17 dwellings per annum would provide a boost. However, to suggest a much higher rate could be sustained would on face value seem entirely unrealistic, even taking into account the post-war 'boom' years build rates.
- 5.9. As at end of March 2018 there was no shortage of land available for development, with planning permission for 89 dwellings at the former Alderholt Surplus Stores site on Daggons Road (3/11/0558 for which affordable housing contributions have been waived in light of the abnormal construction costs) and 44 dwellings at Hawthorns Nursery (3/16/1446), and a further application for 21 dwellings on land at Alderholt Nurseries currently under consideration (3/19/0674) as well as continuing supply of windfall development (largely infill) within the village envelope. Assuming a build rate of around 15 dwellings per annum as a reasonable target, the current housing land supply (145 dwellings as at April 2018) would last for the next 10 years without requiring any further release of greenfield sites.

Employment Needs Statistics

- **5.10.** The Local Plan options paper is not suggesting any additional employment land in Alderholt. There is no evidence of employment land in the wider area, according to the latest Dorset Workspace Study¹⁰.
- **5.11.** As noted in the key statistics, there are few major employers in the parish and a high degree of out-commuting. A more sustainable strategy would look to redress this balance, but this presupposes that the area is (a) attractive and (b) suitable for employment investment. The approximate ratio of local jobs:workers is around 1:4.3, compared to 1.21 across East Dorset and 1:1.1 across Dorset as a whole. The parish would need more than 1,000 new jobs (with no housing growth) to achieve a better balance between jobs and workers. Even to stand still (i.e. with the same level of out-commuting), there would need to be 30 permanent jobs created locally for every 100 homes built.

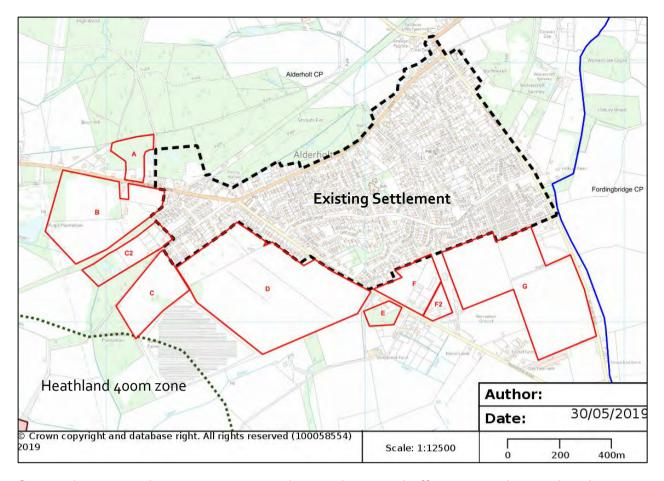
Bournemouth, Dorset and Poole Workspace Strategy and Study (2016) https://www.dorsetforyou.gov.uk/planning-buildings-land/planning-policy/joint-planning-policy-work/bournemouth-dorset-and-poole-workspace-strategy-and-study.aspx

- **5.12.** The current vision set out in the Dorset Local Enterprise Partnership¹¹ identifies major strategic employment sites at Bournemouth Airport, Bournemouth Town Centre, the Port of Poole and the Dorset Enterprise Zone (near Wool in Purbeck). This means that investing in the infrastructure to unlock these and other strategic sites and ensure sustainable travel and access to them is likely to be prioritised compared to a site or sites in Alderholt.
- **5.13.** The 2019 household showed that there was little prospect of significant business growth from within the parish, with only 13 of the 420 households responding potentially looking to relocate to or start up a business in the parish, the majority of which would either be sole traders or small business or 1-5 employees.
- **5.14.** It is clear from the data that in order to ensure Alderholt becomes a more sustainable, self-contained settlement, the focus should be on employment rather than housing growth. However, there is little evidence of intended investment or employer interest in locating to the area, and therefore the viability of such development is questionable.

6. Suggested housing locations

- **6.1.** As described in section 2, the Local Plan proposes housing development on land to the south and west of Alderholt to provide a minimum of 1000 dwellings, including, but not limited to, the following sites:
 - [A] rear of Pittswood, Daggons Road and at The Oaks Daggons Road
 - [B] land at Pug's Fields and Crossroads and Pug's Plantation
 - [C] land adjacent to Blackwater Grove (NB an additional site C2 has been submitted)
 - [D] land south of Ringwood Road
 - [E] land at Cromwell Cottage
 - [F] land at north of Ringwood Road (NB an additional site F2 has been submitted)
 - [G] land south east of the village adjoining Hillbury Rd
- **6.2.** Alternative options to the north and east side of the settlement (north-west of Station Road, adjoining Alderholt Chapel and to either side of the allotments east of Hillbury Road) have also been put forward for consideration by landowners.
- **6.3.** The main environmental constraints impacting on land to the south and west of Alderholt is in relation to the nearby Dorset Heaths (part of the Natura 2000 network of sites protected through the Habitats Regulations). Although not directly impacted by development, it is generally accepted that, due to increased disturbance of breeding birds, trampling of vegetation, an increased risk of fire, predation of ground nesting birds and pollution, any development within 400m of these sites is likely to cause significant adverse impacts that cannot be readily avoided or mitigated. Between 400m to 5km, avoidance or mitigation measures should be possible to allow development to be approved.

A Strategic Economic Vision for Dorset, February 2016
https://dorsetlep.s3.amazonaws.com/Documents/DLEP%20Vision%202016%20LOWRES.pdf



- **6.4.** The sites to the west (A to D) are close to the 400m buffer zone, and given that there are public rights of way connecting from Blackwater Grove to Cranborne Common, it is difficult to envisage that the standard mitigation (of providing suitable alternative natural greenspaces) would reduce the number of residents walking their dogs on the common, particular for site C and the northern and westernmost parts of site D. Site A (north of Daggons Road) is also a site of local nature conservation interest.
- **6.5.** Site F was granted outline planning consent for up to 45 dwellings at appeal in November 2017 (ref 3/16/1446/OUT). A further outline application for 25 dwellings is now under consideration for the adjoining Alderholt Nursery site (3/19/0674/OUT). The Inspector for the first application considered that, in the absence of a suitable accessible natural greenspace having been identified for delivery, a cap was appropriate on the number of dwellings in order to avoid significantly undermining the Dorset Heathlands Planning Framework SPD (particularly as it would become harder to resist similar proposals that could have a cumulative harmful effect on the Dorset Heaths).
- 6.6. The remaining areas have no other particular environmental constraints, other than the need to identify a suitable drainage strategy (given the very level nature of the site and clay-based soils that can give rise to surface water flooding), and the fact that the whole area drains into the River Avon Catchment, which is adversely impacts by phosphorus levels arising in part from sewage water disposal. A strategy has been agreed by the Wiltshire and Hampshire local planning authorities in consultation with Wessex Water and Natural England in respect of how nutrient levels will be managed and what mitigation measures are needed to achieve phosphate neutral development, such as wetland creation and less intensive grazing within the catchment area. East Dorset has not been party to these discussions and the level of proposed development at Alderholt and potential mitigation requirements has not therefore been fully considered.

6.7. There is more uncertainty in respect of infrastructure capacity. A key local concern is in respect of increased traffic on the local road network. The Initial Transport Study undertaken by Dorset County Council in March 2019 reviewed existing traffic data. This estimates that an additional 1000 dwellings would result in an extra 597 trips through Alderholt in the AM peak and 621 additional trips in the PM peak. The development of 840 dwellings in Fordingbridge is estimated to result in an additional 49 trips through Alderholt in the AM peak and 50 additional trips in the PM peak. The report concludes that it is not possible to know without further modelling if the current road network could physically cope with such an increase. Other traffic studies have suggested possible improvements would be required, both locally (at the Hillbury Road/ B3078 junction) and on the wider highway network outside of the parish.

7. The consequences of additional growth

7.1. It is clear from the comparison in Table 3 that the amount of growth proposed in Alderholt through the East Dorset Local Plan Review would be significantly out of kilter with its settlement status. It would appear that Alderholt has been targeted for substantial housing growth simply because it is not constrained by Green Belt or AONB designations (unlike many of the larger settlements in East Dorset) and lies just beyond the critical 400m heathland buffer zone. Yet on this basis the plan would fail to meet the its stated strategic objectives (as illustrated in Table 5).

Table 5. Proposals for Alderholt in relation to the Plan's Strategic Objectives

	Strategic Objective	How this applies to the proposals at Alderholt
1	To manage and safeguard the natural environment of East Dorset	Insufficient consideration has been given to the potential indirect impacts on the Dorset Heaths and River Avon, which are designated European sites that are known to be adversely impacted by residential development. It has not been demonstrated that mitigation would be possible or effective for the quantity of development sought.
2	To maintain and improve the character of the towns and villages, and to create vibrant local centres	The level of development proposed is clearly out of kilter with the proposed settlement hierarchy or its historic levels of development. The level and mix of development proposed would be unlikely to create a sense of place, and no consideration has been given as to whether it would be possible to create a vibrant local centre, particularly given the dispersed nature of the existing facilities (albeit that they tend to be spread along the B ₃ 0 ₇ 8) and the disconnect between that area and the proposed focus for development.
3	To adapt to the challenges of Climate Change	The settlement has very poor transport connections and is not an accessible location. The level and mix of development proposed would not result in a more sustainable patterns of development, and if anything the focus should be on permanent job creation.

	Strategic Objective	How this applies to the proposals at Alderholt
4	To enable the mixed economy of East Dorset to grow, and to develop new employment sectors	There is no employment proposed as part of the plans for Alderholt, and no employment in the local area. The area already has an extremely low workplace: workforce ratio with comparatively high levels of car-based commuting, which would worsen with the addition of further housing.
		The development would result in the loss of productive agricultural land (with land to the south and west of the settlement estimated to be Grade 3 based on the SW regional maps), and also potentially require further farmland taken out of agricultural use to provide mitigation in relation to the European wildlife sites.
5	To deliver a suitable, affordable and sustainable range of housing to provide for local needs	The level of development proposed is significantly in excess of local needs. Furthermore, the level of development proposed is questionable given past delivery rates (even considering the peak building rates that would have been achieved in the latter part of the c2oth) and particularly given the lack of progress on the main brownfield site despite the requirement for any affordable housing having been waived.
6	To reduce the need for people to travel and to have more travel choices	The development is not in a accessible location. It is not focused on a prime transport corridor or near to a town centre. There are very limited facilities in the settlement which are poorly related to the proposed direction of growth. Alderholt is very poorly related to the rail network. There is only one bus service that is not sustainable commercially, and does not allow ready access to local employment opportunities or key facilities (such as local hospitals, further education etc).
7	To help our communities to thrive and help people support each other	There is little evidence to suggest that a proper assessment of the facilities and services needed has been undertaken to inform the proposals.

7.2. The 2018 Sustainability Appraisal¹² appears to underplay the adverse impacts and overplay the positive impacts of a number of the issues regarding development around Alderholt. For example, it rates biodiversity as having uncertain but only minor negative impacts, despite the close proximity to Dorset Heaths and nutrient issues related to the River Avon. It rates an uncertain but positive scores in relation to climate change and sustainable transport, on the basis that the area "is located in proximity to bus stops. Therefore, the residential population resulting from development of this area may be encouraged to use sustainable transport". This is clearly an unrealistic assessment of the likely modal split and journey lengths. Similarly it rates services and facilities as uncertain but positive on the basis that the development could increase access to services, when there is no evidence to suggest that this can be delivered. It also (rather bizarrely)

East Dorset Local Plan Review Sustainability Appraisal Report and Appendices https://www.dorsetcouncil.gov.uk/planning-buildings-land/planning-policy/christchurch/local-development-framework/christchurch-and-east-dorset-local-plan-review.aspx

rates economy / employment as uncertain but positive on the basis that the contributions towards transport infrastructure and additional retail, health and community facilities could increase access to a variety of employment opportunities.

8. Alternative Strategies

- **8.1.** In accordance with the Environmental Assessment of Plans and Programmes Regulations 2004 (SEA Regulations), reasonable alternatives must be assessed and reasons given for selecting any preferred policy choice and rejecting the alternatives, taking into account the objectives and geographical scope of the plan or programme.
- **8.2.** Chapter 2 of the 2018 Sustainability Appraisal deals with reasons for selecting the alternatives dealt with in the Local Plan Review. However the explanation is confused and lacks transparency. Para 2.19 refers to a number of site options suggested by consultees, which were subject to a sustainability assessment in 2017, the final results being published in Appendix 3 of the SEA. It then refers to (but does not explain more about) a further sieving exercise that informed the draft policies. As far as it is possible to tell, there is no explanation regarding the reasonable alternatives considered against Policies 3.4 and 5.28 (in relation to an alternative distribution of growth) and why these were alternatives have been rejected.
- **8.3.** Given that the proposed development clearly does not meet the strategic objectives of the plan, the rejection of other alternatives that similar do not fully meet these strategic objectives would be unreasonable. If limited to the East Dorset area, one obvious alternative would be the release of additional Green Belt land around the larger and more sustainable settlements (the strategy had already deemed the release of Green Belt land as necessary). Furthermore, with the decision to subsume the work into the creation of a Dorset Local Plan, there will also be further opportunities in the wider area that need to be considered, which could (for example) include a new town.

Release of Green Belt land

- **8.4.** The Green Belt covers over 47% (16,840ha) of East Dorset District and is concentrated to the south of the District where it abuts the conurbation. It was first designated in 1980, as part of the adoption of the South East Dorset Structure Plan (1980). With the detailed boundaries subsequently defined through the Local Plan.
- 8.5. The extent of the Green Belt was last considered in the Christchurch and East Dorset Local Plan Part 1 Core Strategy (adopted April 2014) which included a number of revisions to the Green Belt at that time, amounting to some 103.9ha. At that time the Council recognised that "Evidence from the Councils' SHLAA Reports (ED32,33) indicate limited potential within the existing urban areas to accommodate the level of residential development required to meet the needs within the Plan area identified within the SHMA (ED27). The only way the Councils consider that sufficient land can be made available to meet the residential and employment needs within the Plan area is for limited changes to be made to the Green Belt boundary. Large parts of East

Dorset District are not within the Green Belt, but are remote from major settlements, services and facilities and would not provide a sustainable form of development."¹³

- **8.6.** The changes at that time included amendments at:
 - > FERNDOWN and WEST PARLEY to accommodate over 600 new homes, land for employment development plus additions to the village centre of West Parley which could include a convenience foodstore
 - > VERWOOD where the release of two sites to accommodate about 300 new homes to the north of the settlement is proposed
 - > WIMBORNE to accommodate over 1,200 new homes on four separate sites
 - > CORFE MULLEN to accommodate about 250 new homes at the northern end of the main built area (the total capacity has since been reduced as the school is no longer relocating)

In addition land was also released for employment at Three Legged Cross and Sturminster Marshall. There were no proposals for major housing sites at West Moors or St Leonards and St Ives, nor at the lower tier settlements (as development in these locations was not considered to be sustainable).

- **8.7.** In April 2017 Christchurch and East Dorset Councils commissioned consultants LUC (Land Use Consultants) to undertake a Green Belt study¹⁴ to inform the Local Plan Review. The purpose of the study was to
 - > provide an independent, robust and transparent assessment of how land in the Christchurch and East Dorset Green Belt performs against the purposes of Green
 - > to examine whether any land on the edge and adjoining the Green Belt boundaries should be added to the Green Belt
 - > to consider whether any 'washed over' villages within the Green Belt should instead be taken out of the Green Belt; and
 - > to review whether any inset settlements should be designated as Green Belt.

This initial study did not specifically consider release Green Belt land for development, but simply focused on how each area met statutory Green Belt purposes.

8.8. The review concludes that "Very few locations make less than a relatively strong contribution to one or more Green Belt purpose." With further analysis it becomes apparent that about 38% of the land within the Green Belt in East Dorset actually only scored as being important in one of the national criteria for including land within the Green Belt. The most commonly cited reason was safeguarding the countryside from encroachment – with this assessment reflecting the strong countryside character (and few urbanising features) of much of the land.

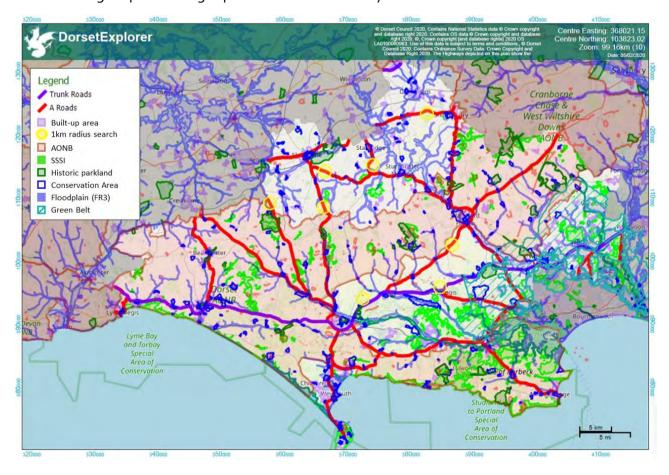
¹³ MATTER 2: GREEN BELT (KS2) Statement by Christchurch and East Dorset Councils August 2013 <a href="https://www.dorsetforyou.gov.uk/planning-buildings-land/planning-policy/christchurch/local-development-framework/local-plan-part-1/pre-submission/eip/pdfs/el/matter-2/the-councils-statement-matter-2.pdf

Green Belt Review Sept 2017 https://www.dorsetcouncil.gov.uk/planning-buildings-land/planning-policy/east-dorset/local-development-framework/evidence-base-studies/christchurch-and-east-dorset-green-belt-assessment.aspx

- **8.9.** All of the main settlements within East Dorset are within the South East Dorset Green Belt therefore any expansion of these will require the release of Green Belt land. The Local Plan options includes proposals for the further release of Green Belt land at:
 - > FERNDOWN and WEST PARLEY area of search to the south for at least 580 new homes
 - > VERWOOD modest area of search to the south for at least 85 new homes
 - > CORFE MULLEN area of search to the north for at least 235 new homes
 - > WEST MOORS area of search to the east for at least 170 new homes
 - > STURMINSTER MARSHALL (rural service centre) area of search to the west and southeast for at least 250 new homes
- **8.10.** Additional land was put forward through the SHLAA process (2017) in locations such as around Colehill, west of Corfe Mullen, south-west of Three Legged Cross and east of Verwood, but such sites appear to have been excluded on the basis of their Green Belt status (or not deemed necessary to allocate).

New Town Locations in the wider Dorset area

8.11. Whilst it is accepted that the development of a new settlement is likely to take some years to gain momentum, and also that much of the county is constrained (particularly due to the coverage or the two AONBs and the Green Belt), there are identifiable locations that are outside of the AONB and Green Belt, not overly constrained by environmental designations, well-related to the A-road network and potentially distinct from other built-up areas that could be considered. The following map shows eight potential areas that may fit this criteria.



9. Key conclusions

- **9.1.** Alderholt is a comparatively large village, that is mainly a product of a major housing boom in the late c20th following the closure of the railway and installation of mains drainage. The significant increase in houses during this period has resulted in a dormitory settlement that is poorly served by roads or rail, and has no major employment or community facilities. It has far fewer facilities than Beaminster, a similar-sized town in West Dorset that has benefited from a much longer history.
- g.2. The proposal put forward through the East Dorset Local Plan Review, which was to development at least 1,000 further dwellings in this location, is in complete contrast to the plan's stated strategic objectives. Alderholt appears to have been targeted on the basis that it has no Green Belt or AONB status (both designations run up to but do not cross the parish boundary). The level of housing proposed is completely disproportionate to (a) the settlement size, (b) its position in the settlement hierarchy (c) the housing needs of the local area which Alderholt serves. It is not balanced by any employment provision (which is particularly important given the unsustainable balance between local jobs and resident of employment age in the parish). The scale of growth proposed through the East Dorset Local Plan Review would bring Alderholt's population in line with many of the smaller towns across Dorset, but without the facilities those towns benefit from. Furthermore, there are obvious difficulties in creating a vibrant local centre for Alderholt, given that the existing facilities are scattered and the potential areas of growth do not readily coincide with a natural 'High Street', or attracting any significant level of employment.
- 9.3. There are other issues of concern relating to how the East Dorset Local Plan Review was prepared, and how the proposals have been assessed. There has been no meaningful discussion and cooperation with the adjoining local planning authority and service providers that is necessary to understand the cross-boundary consequences and infrastructure needs.
- **9.4.** The sustainability appraisal that accompanied the first stage of the review fails to clearly identify and appropriately examine all reasonable alternative options. Furthermore, the area around Alderholt is particular sensitive in terms of indirect impacts on European sites, but this does not appear to have been fully recognised in the plans. The provision of a SANG needs to be identified and further consideration given as to whether the recreation and other impacts of development closest to the Dorset Heaths would be offset. Mitigation measures in respect of the River Avon SAC also do not appear to have been discussed to assess whether these are deliverable.
- 9.5. A more proportionate level of growth for Alderholt (taking into account the wider strategic need for Dorset), would be closer to 15 dwellings per annum (i.e. in the region of 225 dwellings over a 15 year period), accompanied by investment to support employment growth and improved sustainable transport links. There are already extant planning permissions that can deliver the majority of this housing growth, although they will only bring about limited affordable housing provision and no employment.
- **9.6.** The decision by Dorset Council to stop work on the East Dorset Local Plan Review, in order to progress the production of a Dorset Local Plan by 2023, is to be welcomed. This will provide an opportunity for the future development of Alderholt to be more carefully examined, and hopefully for the evidence compiled as part of this report to be taken into account.

Alderholt Parish Council Response to Dorset Council Local Plan Volume 2 Section 18

1. What level of growth should take place at Alderholt?

- Alderholt is defined in 2.3.14 an fig 2.4 as being a Tier 3 village which therefore has a development boundary, and is considered appropriate for small scale infilling to meet local needs. Para 2.6.6 says that an option of significant growth at Alderholt has been considered but this would lead to a significant improvement in the self-containment of the village to enable it to be considered sustainable development. "Significant Growth" would make Alderholt roughly the size of Fordingbridge 3 miles away or Shaftesbury. These towns have the necessary infrastructure to support the scale of development, Alderholt has none, and such development at Alderholt would not meet the interpretation of policy Dev6.
- Currently there is planning permission passed for 192 new houses in the village and it is our view that this number would satisfy local demand during the period of this plan with only a small number of additional homes added over the period of the plan. This is borne out by the 2017 village survey which shows that 90% of the respondents wanted less than 200 new dwellings. So, Local demand can be achieved by building the 192 houses already approved with further infill contained within the existing village envelope, and represents an 18% increase on the current level of housing in the parish
- 18.2.4 Alderholt Option 1 suggests another 300 houses for Alderholt. With the 192 planning permissions already granted and some infill this would create over 500 new houses. This would create over 650 new commuters (40% increase) with nearly 400 of them travelling over 20Km to work.
- The suggestion that Alderholt could be increased in size by 40% (Option 1) with very little in the way of additional infrastructure seems to go against the very heart of the principles underlying the document such as from Fig 3.1 "We will take actions to minimise the impact of climate change including minimising flood risk and to reduce the impact on the climate by locating and designing developments to reduce distances travelled and minimise energy use".
- We note that Lytchett Matravers which is of a similar though slightly larger size than Alderholt is suggested to receive only 200 houses, and indeed the major town in Dorset, Weymouth has a suggested increase in housing of only 550.
- One asks if the 300 additional dwellings in Option 1 at 2.28 people per dwelling as per the 2011 Census giving an increase of 684 people which equates to a 23% increase in population is of itself sustainable?
- Any further growth in Alderholt is in complete contravention to the Strategic
 Priorities as laid out in Vol 1 Strategy and Topics, Pages 27 and 28 and the statements
 that say "How the Local Plan will meet this Priority". Building in Alderholt will not
 help towards any of these priorities. Alderholt has no public transport and no larger
 towns where employment and services are located are within a 15 minutes' drive.
- Advice currently stated by Hampshire County Council and New Forest District Council is most clear in the 2020-2026 NFDC Future Plan that facilities are at capacity.

2. If Alderholt was to be identified for significant expansion, what improvements would be needed to improve the self-containment of the settlement?

• 18.3.4 a new link road to replace Ringwood Road is suggested, but Major Roads improvement would be required to link to the A338 at Harbridge, the A31 at Ringwood and on the B3078 towards Cranborne and down to Verwood. The first two of these would require work in unlikely collaboration with Hampshire Roads Authority. The nearby town of Fordingbridge has development plans for 1700 new homes in Hampshire and they are against large development in Alderholt as it would severely overcrowd the town adversely. Please refer to the responses from Fordingbridge Town Council and The New Forest District Council both of whom are against any major development in Alderholt.

• Further detail regarding Highways:-

Highways: Route 1. B3078. Route 2. Verwood. Route 3. Harbridge/Ringwood. Route 4. Sandleheath. Correspondence from Dorset Council Highways Section: Noted that funding will be limited, hence that no provision for major Road links is currently under consideration with any provisional finance for the future. Information issued (Ref: Dorset Highways Transport Policy Manager). Hampshire Council likewise have no plans for any future improvement scheme to the B3078.

Route 1. B3078: This road is of a rural nature, narrow with many places reduced to single width only. Two difficult 90 degree bends exist within Alderholt, along with dangerous narrows towards Fordingbridge. Throughout the route to Fordingbridge narrow conditions exist, with numerous extreme restrictions throughout the historic Town's listed buildings. The B3078 route to Cranborne likewise has many narrow road widths, acute bends, single vehicle passage type streets with much negotiating around numerous parked vehicles at any time of the day or night.

Route 2. Alderholt/Verwood route which commences direction at Cripplestyle is a rural type road with two 90 degree bends, plus many narrow single width areas. (Traffic Data not available from Dorset Council for this route).

Route 3. Village route via Harbridge towards Ringwood is extremely rural enduring many traffic side lane junctions with poor visibility and narrow single track sections. (No Traffic data available from HCC).

Route 4. This route north towards Sandleheath has restrictive bridges (Old railway Bridge and Mill Bridge). Railway Bridge height restriction and the Mill Bridge width and weight, the route throughout has many narrows, blind bends of rural nature making it unsuitable for increase traffic.

B₃078 Traffic Flow Data: (Fordingbridge Road, Alderholt) Issued by Dorset Council for 2020/21. Note: Current Dorset Council advice that these flow levels are down by 28% due to Covid-19 effect.

Daily 2020 Vehicle flow volumes. Average 4047 (28% Adjusted 5180)
Annual 2020 Vehicle flows volumes. Average 1,477,155 (28% adjusted 1,890,700)

- New schools at all tiers would be required in Alderholt. At present pupils from Alderholt are bused to Burgate, Wimborne and Cranborne. The Burgate schools in Hampshire are likely to be oversubscribed as the development in Fordingbridge takes place precluding Alderholt pupils from attending or necessitating further expansion.
- Local Health provision would be required. At present most villagers are registered with either Fordingbridge or Cranborne Surgery. Both have difficulty in getting

Doctors and Fordingbridge, in particular, is concerned whether they can meet the planned growth in Fordingbridge without adding extra pressure with development in Alderholt.

- At present we have a locally funded occasional bus service (3 days per week) which
 runs outside normal travel to work hours. To be sustainable we would require an 18
 hour per day regular bus service to Fordingbridge and Ringwood seven days per
 week.
- Service Provision. This would require upgrading our water supply and drainage. Added to this would be a requirement for better gas & electricity supply.
- Alderholt currently enjoys poor broadband connection AND poor mobile phone receivership. More housing just makes more usage and even poorer reception until major work is carried out.
- Most residents of working age need to travel long distances to their employment which is often not only outside the village but, usually, outside the county. We should not be developing housing to suit employers in neighbouring Counties.
- We currently have only two retail outlets in the village a Co-op and a2nd hand children's wear shop. There is also Wolvercroft Nurseries which not only serves the village but attracts customers from fairly long distances. Development in Alderholt would require significant new retail premises selling a wide range of merchandise.

3. Are there any factors that may inhibit the deliverability of significant expansion of Alderholt?

- Obtaining any help from Hampshire County Council or New Forest District Council would be highly unlikely due to their commitment to their own plans to enlarge Fordingbridge. This is included in their County Plan and would be unable to cooperate with Dorset until that plan has run its course!
- There are more sustainable areas totally within Dorset that would be less expensive, kinder to the environment and closer to established infrastructure (road and rail) and employment e.g. Dorchester and Crossways.
- We would only get a doctor's surgery when the population exceeds 20,000. Large scale expansion would add intolerable pressure on both the Fordingbridge and Cranborne surgeries to such an extent that it could well cost lives!
- The land north of Station Road houses several protected species and should not be made available for development.
- Both options 1 & 2 contravene Dorset's own climate control and toxic emissions regulations.

Section 1.3 states the need to lower greenhouse gases (GHGs) which cause global warming, and that the transport sector produces 28% of net GHGs emissions. The local plan will help reduce the need to travel through its role in managing the location of development and encourage the use of public transport.

Section 2 Development Strategy, the Strategic Priority Climate and Ecological Priorities says that you will minimise the impact of climate change by designing and locating developments to reduce distances travelled and focus travel on active travel and public transport options.

1.3.14 says that the former East Dorset had the highest number of commuters in the country (79.5%). The 2011 Census shows Alderholt with 1.3 workers per household of which 80.4% commute, 60% of them travelling over 20Km to work.

- The level of funding required to supply the infrastructure for option 2 renders this
 development unaffordable and unsustainable. The impact it would have on
 Fordingbridge is not just "likely" but indisputable.
- As Alderholt lies within the catchment of the River Avon Special Area of Conservation (Salisbury to Christchurch) any development would have an adverse impact due to the potential eutrophication of the river by increased phosphate levels as a result of development. The Sustainability Appraisal for Alderholt (pages 145 and 146 cite this issue recommending that any new development must be phosphate and nitrogen neutral. We understand Wessex Water are very concerned about the Fordingbridge developments currently underway which will create maximum capacity on the sewage plant system, without even considering any increased harmful impact further development in Alderholt would have.
- Requirement for extensive areas of SANG to mitigate against adverse impacts on the Dorset and New Forest protected heathlands.
- If mineral extraction at Purple Haze is approved, there will be increased HGV pressure on this inadequate local road system.
- The area identified as ALD1 includes the Bonfire Hill SNCI and is adjacent to land that in a recent survey for PA 3/21/0046 has shown foraging and commuting corridors for 8 species of bat and supports an exceptional reptile population.

CONCLUSIONS

We believe that the vision of self-containment for Alderholt is unrealistic. Neither of the 2 options in the consultation document is sustainable, deliverable or required and we should request that an option "3" be considered where future development during the period of the plan is limited to those houses already planned with any further approved infill within the existing village envelope.

We support the policies for small (1 to 10 dwellings) rural exception sites for "affordable housing"

We attach the report produced by Jo Witherden (Alderholt and the East Dorset Local Plan Review – February 2020) which contains background information supporting this rejection of both options 1 and 2.



Alderholt Neighbourhood Plan CONSULTATION STATEMENT

Prepared by: Dorset Planning Consultant Ltd, on behalf of Alderholt Parish Council

This Consultation Statement summarises all the statutory and non-statutory consultation that has been undertaken with the community and other relevant statutory bodies and stakeholders in developing the Alderholt Neighbourhood Plan (NP). It describes how concerns have been addressed and what changes have been made to the final Plan as a result of the pre-submission consultation.

The purpose of this document is to demonstrate that the Neighbourhood Plan has been developed on the basis of wide and thorough community engagement. More specifically, the neighbourhood planning regulations require a consultation statement to be produced which—

- (a) contains details of the persons and bodies who were consulted about the proposed neighbourhood development plan or neighbourhood development plan as proposed to be modified;
- (b) explains how they were consulted;
- (c) summarises the main issues and concerns raised by the persons consulted; and
- (d) describes how these issues and concerns have been considered and, where relevant, addressed in the proposed neighbourhood development plan or neighbourhood development plan as proposed to be modified.

Date of report: April 2024

CONTENTS

Stage 1.	Vision and Objectives	2
Stage 2.	Site Options – Landowner Consultation	4
Stage 3.	Options Consultation	5
Stage 4.	Local Green Spaces – Landowner Consultation	10
Stage 5.	Regulation 14 pre-submission consultation	13
Appendix	1: Scoping File Note	63
Appendix	2.Display boards and survey used in the Options Consultation	65
Appendix	3.Display boards and survey used in the Pre-Submission Consultation	76

Stage 1. Vision and Objectives

What was done:

- 1.1 The Parish Council set up a committee to prepare a Neighbourhood Plan for Alderholt, which met for the first time in the summer of 2020. Prior to this, the Parish Council had set up a Local Plan Liaison Committee, as the possible large-scale expansion of the village suggested as an option in the Local Plan Review in 2018, and as part of that work had undertaken two fairly extensive household surveys (in 2017 and 2019).
- 1.2 The first consultation event that took place after work commenced on the Neighbourhood Plan, was in the form of a focus day, held on Saturday 5 February 2022. This was a facilitated event, with various representative groups hosting stalls on specific topics (housing, trailway, transport, leisure, education, environment, young people and employment), asking for feedback by way of post-it notes with maps, and using photographs etc used to show how Alderholt had changed over time and encourage discussion on what had worked and what hadn't. Comments on post-it notes were then tabulated into a spreadsheet. The results from this and the previous household surveys fed into the first draft of a Vision and Objectives for the Neighbourhood Plan.
- 1.3 Progress on the Neighbourhood Plan was then presented to the Parish meeting on 1 April 2023, which ran between 10.30am - 1pm. The displays included the draft 'vision', information on the housing numbers and potential sites (as identified from the Strategic **Housing Land Availability** Assessment). This was publicised via posters displayed around the parish, communicated by social media via various channels, and included in the March and April editions of the parish magazine. In addition, banners were used to raise awareness of the meeting.

Copy of page advert in the Parish Magazine

Who responded:

1.4 Whilst an exact tally of people attending the February 2022 focus group session was not kept, the Committee estimated that between 300 and 400 people attended. There were 47 attendees at the Annual Parish meeting in 2023.

ALDERHOLT ANNUAL PARISH MEETING

ON

SATURDAY 1st APRIL 10.30am — 1.00pm IN THE VILLAGE HALL

Get involved young and old!

IT'S YOUR VILLAGE

IT'S YOUR FUTURE

IT'S YOUR VIEWS

IT'S YOUR IDEAS

IT'S YOUR OPPORTUNITY

IT'S YOUR NEIGHBOURHOOD PLAN

Main findings:

1.5 Whilst the findings from the Focus Day consultation were not documented at that time, an analysis of the responses was undertaken by Dorset Planning Consultants Ltd, together with data from the earlier surveys – see File Note in Appendix 1. In particular, the response collated from the consultation indicated that the main concerns of local residents related to housing, transport and local facilities, as summarised below:

Housing

Main concerns noted were regarding the potential scale of growth, and the impact on the village and its facilities. If additional houses are built this should include social housing that is genuinely affordable to local people. The existing consents should be progressed first – particularly the Surplus Stores site as this is brownfield land.

Transport

Main concerns were the lack of any viable alternatives to the car, and that the highway network is inadequate for major traffic increases and there are problems with speeding traffic. There could be better traffic management (speed and HGV restrictions), and better public transport is needed. The trailway could provide a safe cycling route (but recognising that this is unlikely to operate as an effective alternative to the car)

Leisure and Facilities

The village would benefit from additional facilities – such as a gym or skate park, a youth club and a better network of footways for getting around the village. Concerns regarding capacity in the local schools, access to healthcare and the reliability of the internet / broadband connections

1.6 These findings were used to inform the first draft of the vision and objectives. Feedback at the Annual Parish meeting, however was limited due to the consultation on the Alderholt Meadows outline planning application (P/OUT/2023/01166) – with those who attended generally speaking against the planning application. As a result, it was considered appropriate to re-consult on the vision and objectives at the next opportunity.

Stage 2. Site Options – Landowner Consultation

What was done:

- 2.1 In May 2023 landowners were contacted to check that the information about the availability of their site/s, as recorded by Dorset Council in the Strategic Housing Land Availability Assessment, was correct. This was done via email / letter with landowners either known or records checked via HM Land Registry.
- 2.2 The landowners were advised that initial research (in terms of housing numbers) indicated that it was likely the Neighbourhood Plan would look to make provision for about 50 dwellings in total over the next 12 years. As such, the Parish Council were interested in identifying one or more sites to deliver this quantum of development, and which would deliver at least 35% as affordable housing as part of the housing mix (although sites that would provide a higher proportion of affordable housing are likely to be more favourably considered). The first draft of the Neighbourhood Plan vision and objectives was also attached for information.
- 2.3 The landowners were asked to confirm their contact details, and whether:
 - the site area as mapped for the SHLAA was correct (if not please could they supply an accurate map)
 - they would wish their site to be considered for one of more of the following:
 - Open market housing
 - o A mix of open market and 35% affordable housing
 - A higher level of affordable housing (please specify)
 - Employment / workspaces
 - Mix of development (all of the above)
 - Anything else (please specify)
 - they wished to make any comments in terms of how their site could help meet the draft objectives.

Who responded:

2.4 Responses were received in relation to all sites, although this did require some follow-up contact to achieve, and not all responded to all of the questions.

Main findings:

2.5 Three parties indicated that they did not wish their sites to be considered – these were the Parish Council (in relation to the Recreation Ground) and two private owners of the plots known as Pittswood on Daggons Road and Cromwell Cottage on Ringwood Road. Whilst no direct contact was received from the owner of the site known as The Oaks on Daggons Road, the agent, Chapman Lily Planning, confirmed that they had contacted the owner and had had no response/instructions from them with regard to the site.

Stage 3. Options Consultation

What was done:

The options consultation was held in July 2023. This was done to get feedback on the potential site options that had been identified and assessed, as well as checking the vision and objectives, and whether the NP committee had identified those facilities and features (such as important views and local green spaces) that were valued by the community.

A two-page spread about the consultation and progress on the Neighbourhood Plan was included in the June 2023 issue of the parish magazine, and made available on the Parish Council website. A further single page advert was also placed in the July 2023 issue of the parish magazine to flag up the consultation events on 8th and 17th July. Posters were distributed around the village, and the consultation promoted on Alderholt's Facebook page from the end of June. A Prize Draw was also offered to encourage a good response level, given the potential for consultation fatigue.



Two drop-in events were held in the village, the first on the morning of Saturday 8 July from 10 – 12:30pm, the second on the Monday evening of 17 July between 7 to 9pm. These were manned by volunteers from the NP committee, and used display boards. Printed copies of the survey forms were made available. Copies of the display boards and survey are provided in Appendix 2.

Who responded:

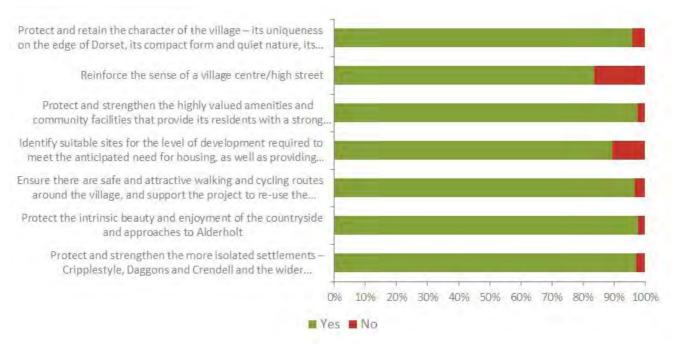
174 completed survey forms were received, representing 233 people (as some forms were completed by a couple or family rather than individually). The majority of responses were from people living in the village, with a broadly even distribution across the area (although slightly favouring the eastern side of the village), as shown in the table below:

Village - South (south of Earlswood / Birchwood Drive)	53	27.0%
Village - West (between Park Lane / the Churchill Arms)	38	19.4%
Village - East (between Park Lane / Hillbury Road, north of Birchwood Drive)	75	38.3%
Daggons	14	7.1%
Other outlying hamlets / farms (Cripplestyle, Crendell)	5	2.6%
Outside of the parish	11	5.6%

Main findings:

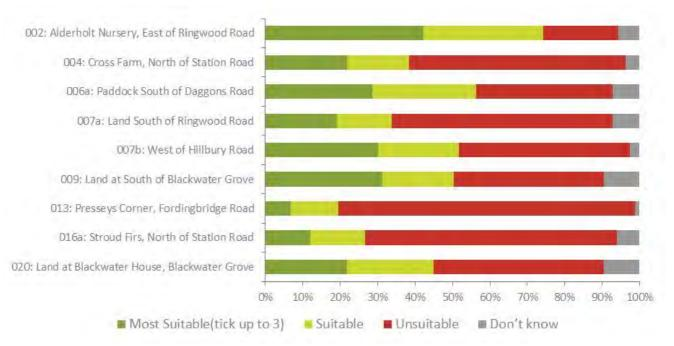
Vision and Objectives

The vision was broadly supported (average rating 3.5 out of 4 stars) and all of the proposed objectives received over 80% support.



Site Options

The consultation focused on the shortlisted options identified through the site options assessment undertaken by AECOM.



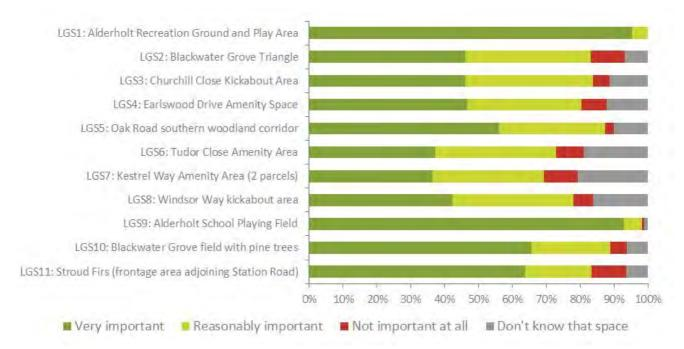
There were mixed views on the merits of the different site options, and these were examined further with reference to the comments and considering the area of the village where the site was proposed. Sites 004, 007a, 013 and 016a were clearly considered unsuitable by the majority of residents. Site 020 was finely balanced between those that felt it was suitable versus those that

did not. The remaining sites all had more people suggesting that they may be suitable (than not), with sites 002, 006a and 009 having the fewest negative responses.

There was no indication that any of the sites rejected at the first stage needed to be reconsidered in preference to the shortlisted options (90% of responses to this question were 'no').

Local Green Spaces and Views

The 11 Local Green Spaces put forward by the NP Committee as possible options were broadly agreed by those responding to the survey, with at most only 10% of respondents indicating that the spaces were not important, and at least 69% saying that they were important.



Additional green spaces were suggested for consideration, including Bonfire Hill, the allotments, and several of the site options. These suggestions were considered by the NP Committee.

Similarly the 5 important views suggested were also endorsed, with at least 80% of respondents agreeing that each one was important. Suggestions were also put forward for other views to be considered, including views across some of the site options.

Design

Several questions were posed regarding which housing styles and layouts people thought would be appropriate for Alderholt – the results of which were passed onto AECOM who were tasked

with preparing some design guidelines.

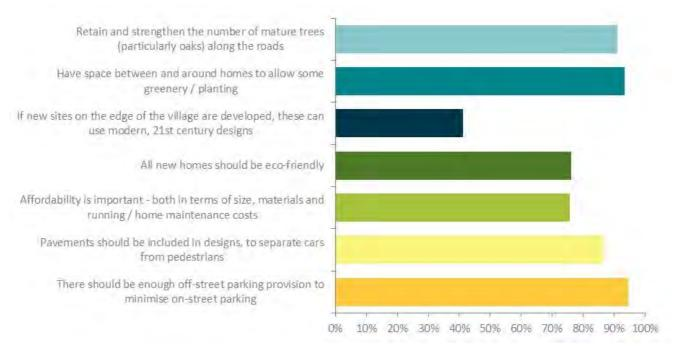
Photo 1 was the most popular, followed by Photo 6, then 7. Photos 2 to 5 were the least popular.

Additionally, for each photo, people were asked what they liked or disliked about the development. They were asked to evaluate building



appearance, parking arrangement, architectural variety, open space, relation to context, accessibility. They were also invited to make any additional detailed comments. Photos 1, 6 and 7, which had received the most positive feedback, were generally liked in terms of their building appearance, architectural variety and open space – these factors were seen as the most positively influential. The other developments received a more mixed response.

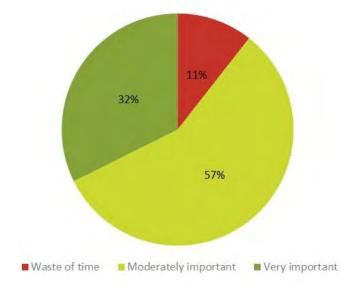
Residents were then asked to what extent they agreed with design ideas suggested by the NP Committee. The following indicates the proportion of respondents who agreed with the suggested approach. Most were endorsed by at least 75% of those responding, with the exception of modern designs on the edge of the settlement.



Residents were then invited to rank these ideas in terms of their overall importance. Trees, green spaces, pavements and parking provision were ranked as most important. Affordability and eco-friendly design were ranked as fairly important. Modern, 21st century designs were ranked as least important. Finally, residents were asked to outline which design elements were of most and least importance for future development. The most important factor respondents identified was rural character; followed by open spaces and energy efficiency, pavements and parking provision. Affordability and beautiful designs were identified as least important.

Heritage

A question was also included to gauge how much time should be spent on identifying non-designated heritage assets, as this could potentially delay the preparation of the Plan. The response suggested that it was moderately important, and therefore some work on this was undertaken within the resources available to the committee.



Stage 4. Local Green Spaces - Landowner Consultation

What was done:

In September 2023, based on the feedback from the Options consultation, the landowners of the various Local Green Spaces likely to be included in the Neighbourhood Plan were identified and contacted by email / letter. The proposed Local Green Spaces were:

- LGS1 Alderholt Recreation Ground and Play Area
- LGS2 Blackwater Grove Triangle
- LGS3 Churchill Close Kickabout Area
- LGS4 Earlswood Drive Amenity Space
- LGS5 Oak Road woodland corridor
- LGS6 Tudor Close Amenity Area
- LGS7 Kestrel Way Amenity Areas (2)
- LGS8 Windsor Way kickabout area
- LGS9 Alderholt School Playing Field
- LGS10 Blackwater Grove field
- LGS11 Strouds Firs
- LGS12 Bonfire Hill

The landowners were provided with:

- A map showing the proposed site;
- A brief explanation about Local Green Space designation and the NPPF criteria (i.e. that the
 green space is in reasonably close proximity to the community it serves; is demonstrably
 special to a local community and holds a particular local significance, for example because of
 its beauty, historic significance, recreational value, tranquillity or richness of its wildlife; and
 is local in character and is not an extensive tract of land);
- Clarification that land can be considered for designation even if there is no public access. However designation does not in itself confer any rights of public access over what exists at present or any specific requirements as to how the land is managed.

They were asked to give their views on the possible designation of their land.

Who responded:

Responses were received from landowners in respect of the following spaces:

LGS	Landowner comment
LGS1 Alderholt Recreation Ground and Play Area	Agree with designation Alderholt Parish Council
LGS5 Oak Road woodland corridor	We do not want our property, LGS5, included in the Green Spaces Plan and we would object very strongly to any decisions to the contrary. When we bought the land, the Park Lane end was a complete mess. It had been used by "fly tippers" and it took months to clear the debris. Eventually, we cleared the rubbish and had the area levelled off and put down to grass. By keeping the grass short, it looks as though it is part of

	the front garden of No 43 Park Lane. As a result of all our work, we would like to keep it in private ownership and not part of any local plan. The Woodland section is subject to various restrictions and has no monetary value. The only way that we would agree to the Council could including the woodland section as a Local Green Space would be for the Council to take ownership of the woodland.
LGS10 Blackwater Grove field	I do not wish for my land to be put forward as Local Green Space within the Neighbourhood Plan. The land has recently formed part of a planning application submitted by Dudsbury Homes Ltd (planning reference P/OUT/2023/01166 Land south of Ringwood Road Alderholt) which was refused planning permission and is also being promoted through the emerging Dorset Local Plan. This area was proposed as Suitable Alternative Natural Greenspace (SANG) to help mitigate the impacts of recreational pressures on protected habitats, and therefore forms part of a more strategic approach to the future growth of Alderholt being promoted and considered through the Local Plan making process. I have not seen or been provided with any rationale for the proposed Local Green Space designation meeting the NPPF tests. The test that the proposed LGS is 'demonstrably special to a local community and holds a particular significance e.g. its beauty, historic significance, recreational value, tranquillity or richness of its wildlife.' has not been met. LGS10 is regularly cut for grass and / or grazed by livestock and is utilitarian in its use. It has no public access and therefore no recreational value. It has no special features or beauty that make it stand out. It carries no historic significance, is less tranquil than other land that is further from the settlement and is not rich in wildlife. I am not aware of it ever having any special connection to the residents of Alderholt, given that it has been in my or my family's ownership for approximately the last 100 years.
LGS11 Strouds Firs	Object to the proposed designation of the Strouds Firs. Appears that the designation is being made to prevent development. The wider site extends to 14ha and offers potential to be part developed to support the village if not now, then in the future. The vast majority of land at Strouds Firs is not visible from any public vantage point. Only the area along Station Road is visible to the public and this is not an area that the Estate would include within any development proposals. The LGS also disregards the Government advice that the green area is not an extensive tract of land.

Main findings:

The feedback was discussed by the NP Committee. The lack of responses was considered disappointing, but it was noted that there would be further consultation on the draft plan (and therefore the proposed LGS) as part of the Regulation 14 Pre-Submission consultation. In terms of

the feedback, whilst the objections to sites 5, 10 and 11 were noted, these were not considered to provide any evidence that the designation of these sites would be unsuitable (just unwanted).

LGS5: The different characteristics within LGS5 were noted (woodland corridor and Park Lane grassed area), and it was felt could be better explained within the Neighbourhood Plan description. The latter continues the route of Park Lane, which was considered an appropriate location for an amenity greenspace in the 1971 Village Plan, and is therefore of some historic note in understanding the village's history.

LGS10: The characteristics of LGS10 and its significance to local residents would be described in the Regulation 14 draft plan, and the landowner could comment further as part of that consultation. The two potential roles (potential SANG and LGS) were not considered to be mutually exclusive.

LGS11: The area of Strouds Firs proposed for LGS designation does not extend to the entire site and is approximately 3.4ha. It covers the area closest to the highway, which is both more visible and of greater landscape and wildlife value, and therefore of greatest significance. It does not include the area of potential development land as shown on the Estates' submission to the Parish Council (email 13 June 2023), which indicated that all of the area proposed as LGS could provide flood mitigation opportunities. The two potential roles were not considered to be mutually exclusive.

Stage 5. Regulation 14 pre-submission consultation

What was done:

The consultation on the draft Plan took place during December and January 2023/4, for just over 6 weeks. The consultation was aimed at people who live work or carry on business in the area, and also sent to a range of statutory consultees, including Dorset Council, neighbouring Councils, and organisations such as Natural England, Historic England and the Environment Agency. As the Plan was also subject to a Strategic Environmental Assessment, the draft findings of that assessment were also made available for comment as part of the consultation.

Publicity regarding the plan was posted in the parish news section of the parish magazine for the November and December editions, with an update being given for the January edition. Posters were printed and distributed week commencing 20th November. Social media networks were also used.

Two drop-in events were run by the NP committee, the first on Monday 4th December between 18:30 - 21:00 and the second on Saturday 13th January between 10:00 - 12:30 in the Village Hall. Posters were put up around the village publicising the consultation and drop-in events.

Emails were sent to the following statutory consultees:

- Dorset Council
- New Forest District Council
- Hampshire County Council
- Fordingbridge Town Council
- Ringwood Town Council
- Verwood Town Council
- Ellingham, Harbridge & Ibsley Parish Council
- Cranborne Parish Council
- Sandleheath Parish Council
- Damerham Parish Council
- Natural England
- Environment Agency
- Historic England
- Cranborne and West Wilts AONB team
- National Trust
- Woodland Trust



ALDERHOLT NEIGHBOURHOOD PLAN NEEDS YOU!

Comment on the DRAFT PLAN

ON LINE at

www.alderholtparishcouncil.gov.uk
OR IN PERSON

IN THE VILLAGE HALL

Monday 4th December 6.30pm - 9.00pm

Saturday 13th January 10.00am - 12.30pm

The coart Accession Engineering Pain by the pre-commission (Regulation 14) works). The deather for making representations on the drift all will be placed and the properties of the properties o

- Network Rail Infrastructure Limited
- Scottish and Southern Energy
- Southern Gas Network
- Public Health Programme Advisor
- Royal Bournemouth & Christchurch Hosp's
- Wessex Water
- Bournemouth Water
- Magna Housing
- Spectrum Housing Group

- Forestry Commission
- Fordingbridge Surgery
- Fordingbridge MyDentist
- Alderholt School
- Cranborne GP Surgery

- Stonewater Housing
- Sovereign Housing
- Access Dorset and DOTS Disability CIC
- Dorset Race Equality Council

Copies of the display boards and survey are provided in Appendix 3.

Who responded:

89 questionnaires / emails were received from local residents. Consultation responses were also received from the following Statutory Consultees, businesses and landowners:

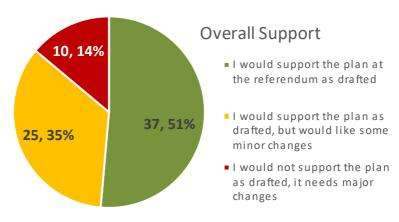
Statutory Consultees Local businesses / organisations Landowners ((Site ref) Alderholt Motors (*) **Dorset Council** 004: Highwood (email) Alderholt Stables (*) - 006a: Macra Limited **Environment Agency** Alderholt Village Hall (*) (via SM) Historic England Fordingbridge and District National Highways - 007: Dudsbury Homes Community Centre (*) South West Water (via SM) The Chris Walker Swingtet (*) - 010/011: N Thorne (via Damerham Parish Council Sandleheath Parish Council NB all of these were completed by SM and email) local residents, and are included in -011: Metis Homes the local resident responses (email)

Late responses (included in the summary of main issues raised) were also received from the landowners of Site 002: Mr & Mrs McIlwain and Site 009 Commercial Freeholds Limited, as well as Natural England and the Cranborne Chase National Landscape.

Main Findings:

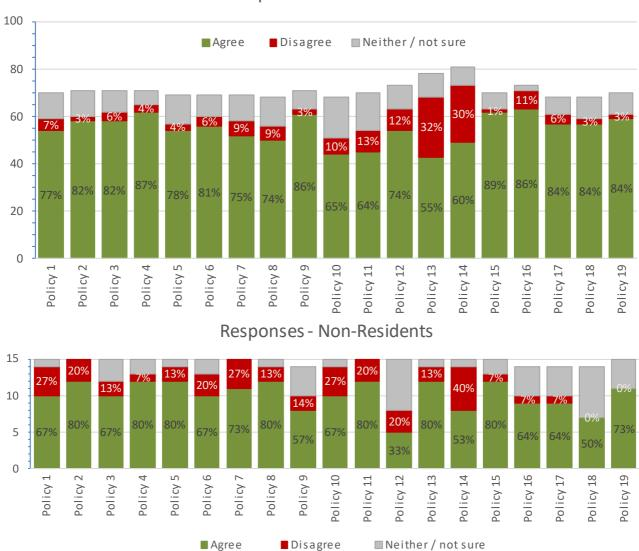
About one half (51%) of those responding to the online survey who live in the area said that they would support the plan at the referendum as drafted, with another third (35%) also indicating

support for the plan, but suggesting that some minor changes made. If making the assumption that those responding via email (and who did not respond specifically on this point) would not support the plan, these proportions would drop to 44% and 29% respectively, with 27% considering that major changes are needed.



The first graph illustrates the level of overall support for each policy as expressed through the survey forms or clearly indicated in the emailed responses completed by local residents. The 15 responses received via Survey Monkey that represented business / landowner interests from people not resident in the area, is shown in the second graph.

Responses - RESIDENTS



The main contentious policies are clearly Policy 13 and 14, which deal with two of the site allocations (Policy 13 is the Paddock, South of Daggons Road, and Policy 14 is land south of Blackwater Grove). However in both cases the majority of those responding agreed with these policies. The issues raised in respect of these sites have been considered, and the respective landowners have been contacted and, where appropriate, supplied further information in relation to the sites.

Natural England did raise concerns regarding the mitigation requirements for the protected heathlands, and also in respect to the trailway routing through Cranborne Common. These issues have been addressed through changes to the plan, and Natural England have advised that they "have no objection to the proposed Neighbourhood Plan modifications. It would be appropriate for a conclusion of no adverse effect on the integrity of the designated habitats and International sites to be reached."

Cranborne Chase National Landscape Partnership raised a number of issues in relation to the potential impact of development on their designated area, both in terms of the dark skies, and also recreational and other indirect impacts. These concerns have been discussed with the Partnership Officer and amendments made to recognise these issues. They are content that the level of housing proposed through the NP should retain its village character, distinctiveness, and cohesiveness.

Several landowners / developers whose sites were not included as site allocations suggested that their (rejected) sites were preferable. However based on the SEA findings and resident's feedback there are no obvious reasons to change the Neighbourhood Plan's site allocations in this regard.

There was broad support for the three projects put forward, with more than three-quarter of local residents stating that they would be in favour of these.

All comments have been read and considered, and the main comments made (as relevant to the plan or process) have been summarised in the table that follows. In some cases where the comment may have been input against one area but is more applicable to another policy / part of the plan, the latter has been used. Every effort has been made to try to summarise remarks clearly, although there may be minor errors due to the wide-ranging nature of the comments received.

Summary of all main issues and proposed response:

Abbreviations: DC = Dorset Council, HRA = Habitats Regulations Assessment, LP = Local Plan, NP = Neighbourhood Plan, NPG = Neighbourhood Plan Group, NPPF = National Planning Policy Framework, SEA = Strategic Environmental Assessment

Respondent/s	§	Para / Policy	Matters raised (summarised)	NPG Response (italics = change to NP)
Damersham and Sandleheath Parish Councils		ALL	Support the plan as drafted	Support noted.
Land promoters Dudsbury Homes (Site 007)		ALL	Dudsbury Homes has submitted proposals which could deliver the Neighbourhood Plan aspirations and create a sustainable village. Regrettably there has been no attempt by the NP Group to engage with Dudsbury Homes in the preparation of this Neighbourhood Plan, even to discuss the basis of the Plan's aspirations and strategy. Progressing this Plan to adoption without major changes will simply set the Plan up to fail its local residents. Dudsbury Homes would again request the opportunity to engage with the NP Group and Parish Council on the development of the Neighbourhood Plan. Dudsbury Homes wishes to avoid the need to submit objections to the NP Examination on these issues where constructive dialogue is possible.	The NP did engage with Dudsbury Homes through the Call for Sites consultation, and they responded that the vision and objectives were not deliverable without a step change in the scale of development. Whilst not explicit in their response, the implication was that this would be of a scale proposed as part of the outline application which had already been submitted to Dorset Council and consulted on. On this basis it is difficult to envisage that there can be constructive dialogue – subsequent response to the options consultation give no indication that Dudsbury Homes are interesting in working with the NP Group to deliver the level of development sought by the local community, nor any additional information on their sites. Nonetheless the NP Group can contact the respondent to ascertain what additional points they would add and in what areas they consider constructive dialogue may be possible.
Dorset Council	1.2	Para 1.2.10 and diagram on page 3	Misses the Regulation 16 consultation which provides a second opportunity for public	The diagram is intended to be a simplistic representation of the process, but reference can be made to the additional consultation stage. Section

Respondent/s	§	Para / Policy	Matters raised (summarised)	NPG Response (italics = change to NP)
			consultation after the plan has been submitted but before the plan goes to the examiner.	1.2 is being updated in any event to reflect the stage reached. Amend diagram to add Reg 16 consultation, and update Section 1.2 to reflect stage reached.
Environment Agency	1.3	Para 1.3.8	Your plan includes areas which are in Source Protection Zones (SPZs), which are groundwater resources that are particularly sensitive to contamination and other impacts. These SPZs should be considered within your plan especially as growth or development is proposed. Potentially contaminative development should be avoided in these SPZ areas. The relevance of the designation and the potential implication upon development proposals should be considered with reference to our Groundwater Protection guidance: https://www.gov.uk/government/collections/groundwater-protection	Noted – this can be referenced in the overview of the area (section 1.3) but only impacts on a very limited area about 100m wide on the border with Damerham parish. There are no definite proposals for potentially contaminative developments being put forward, and given the location would be unlikely to come forward under the parameters set under Policy 10 (and in any eventuality would be covered by national policy in this regard). Reference limited SPZ area within the parish under section 1.3.
Land promoters Highwood (Site 006)	1.5	Objectives	The necessity to adequately plan for and provide affordable housing to meet local needs should be included prominently within the stated 'Our Objectives'	This is covered in the fourth objective – it is not considered necessary to specifically reference affordable housing which is in any event discussed in much more detail in section 4.1.
Cranborne Chase National Landscape Partnership	1.5	Vision and Objectives	The NP 'vision' aligns with its location in the setting of a nationally important and nationally designed NL / AONB and the Partnership supports that vision. The 'objectives' flow naturally from that vision.	Support noted.
Dorset Council	3.1	Policy 1	Noted and supported – although see comments above regarding making Map 3 clearer.	Support noted.

Respondent/s	§	Para / Policy	Matters raised (summarised)	NPG Response (italics = change to NP)
Historic England	3.1	Policy 1	We note and applaud your community's dedication to preserving and enhancing its distinctive historic character through policies designed to identify and protect this, as well as resources aimed at assisting in informed decision making such as the Character Area appraisal and Design Guidance.	Support noted
Land promoters Macra Ltd (Site 006a)	3.1	Policy 1	Broadly in support of this Policy, however is it correct that all houses will require 6m front gardens? This green space could be better served as more public open space or rear gardens.	The policy has been drafted to recognise that there may be exceptions as it uses the phrased 'should generally' and also gives examples of a possible exception by using the word 'such as' in terms of mitigating circumstances.
Land promoters Individual (Sites 010 and 011)	3.1	Policy 1	Not all properties require a front garden, and some variation can be positive.	The policy provides these guidelines to set out clearly the community's expectations, so that applicants have as much certainty as possible about what is likely to be acceptable, as per NPPF paragraph 132. The policy does recognise the possibility of exceptions, but it will be down to the applicant to provide clearly justification of the mitigating circumstances why varying from the guidance is appropriate in that location.
Local resident responses	3.1	Policy 1	The phrase "strong rhythm within the areas of planned development" is not clear enough for a planning policy.	This could perhaps be clarified by including the word 'repetition' and make clear that this is in regard to layouts. Amend first sentence of the third paragraph of Policy 1 to read "Where there is a strong rhythm / repetition of layouts within the areas of planned development (areas CA2a and CA2b as shown on Map 3), that rhythm / repetition should be respected.
Local resident responses	3.1	Policy 1	Not clear why "Large scale backland development behind existing buildings should be avoided" is	This refers to where this would undermine the area's character. It is considered that development

Respondent/s	§	Para / Policy	Matters raised (summarised)	NPG Response (italics = change to NP)
			ignored in relation to development south of Blackwater Close.	south of Blackwater Close can be carefully designed to avoid such harm.
Dorset Council	3.2	Policy 2	Noted and supported	Support noted.
Land promoters McIlwain (Site 002)	3.2	Policy 2	Whilst broadly in agreement the policy should recognise that direct and attractive routes may only be provided where feasible	Noted – this is already accepted to a degree in the policy wording, and paragraph 3.2.5 is intended to convey that best endeavours are demonstrated to achieve such links. The wording has been reviewed and a few further amendments can be included to clarify these points. Amend last sentence of 3.2.5 read: "This may not always be feasible, or may require collaboration with adjacent landowners, and developers should explain what negotiations have taken place within their design and access statements if no link or a sub-standard link is proposed." Amend second bullet of Policy 2 to read "ensuring any proposed on-street parking provision does not visually dominate the street" Amend fourth bullet by adding "where feasible" Amend fifth bullet to start "the inclusion of" Amend penultimate paragraph to read "Cul-de-sac developments should provide safe and attractive onward pedestrian links for a more connected and permeable settlement where this is possible, taking into account the potential for future connections to be made."
Local resident responses	3.2	Policy 2	Provision of lighting on interlinking footways should ideally be low level or baffled to prevent excess light pollution	Noted – the specification of street lighting is a matter for Dorset Council who expect the upward light ratio to be restricted. However it may be useful to refer to the general principles contained

Respondent/s	§	Para / Policy	Matters raised (summarised)	NPG Response (italics = change to NP)
				in the <u>Commission for Dark Skies Lighting</u> <u>Guidelines</u> that lights must be designed to respect biodiversity (in particular in relation to potential wildlife corridors), prevent light spilling into people's homes and properties, or spillage above 70 degrees from the vertical. This is particularly important given that having International Dark Sky Reserve status puts an obligation on the National Landscape Partners, including Dorset Council, to reduce light pollution in the vicinity of Cranborne Chase. Expand 3.2.7 to reference the above considerations, and amend final bullet to read "provision of lighting where new footways are planned, designed to minimise harmful impacts on wildlife corridors, and light spilling into people's homes or upwards into the night sky."
Local resident responses	3.2	Policy 2	Concerns that 'cut through' footpaths from existing cul-de-sacs will increase opportunities for neighbourhood crimes and used inappropriately by electric scooter / bikes going too fast.	It is acknowledged that there can be mixed views on this – better permeability allows for more walking / cycling and potential socialising, but can also increase opportunities for crime. Having considered this further, if onward links are provided, it will be important for these to be designed to avoid allowing easy access to side / rear with no overlooking and that the routes should be well-lit when people are likely to use them. Links may not always be appropriate – for example, where there is no obvious desire lines (so the route would not be well-used). Retain and amend policy and supporting text, to add in reference to avoid allowing access to side / rear

Respondent/s	§	Para / Policy	Matters raised (summarised)	NPG Response (italics = change to NP)
				with no overlooking and focussing on obvious desire lines which should ensure the routes are reasonably well-used.
Local resident responses	3.2	Policy 2	All roads should have a pavement that can be used for running as well as for pedestrians. Currently some main roads lack a pavement area.	The policy encourages the inclusion of a pedestrian footway and tree-pit / verge either side of the carriageway where possible, with 3.2.5 providing further guidance that there should be a minimum of 2m.
Local resident responses	3.2	Policy 2	Concerns that street trees will not be maintained.	If part of the adopted highway their maintenance will be undertaken by Dorset Council as the Highways Authority. Where part of a private highway their maintenance will be considered as part of the landscape scheme, and if linked to the biodiversity mitigation off-sets will be required for a minimum of 30 years.
Dorset Council	3.3	Policy 3	Comments from the Transport Planning Team: The Neighbourhood Plan should refer to the inclusion of secure cycle parking/storage in either Policy 3 or referenced in the sites allocated for development. This is to help encourage cycle use for residents.	The policy was specifically covering provision for cars, as there was no intention to vary cycle parking as covered under existing policy. Policy KS12 of the core strategy simply requires that adequate cycle parking facilities are provided by the developer to serve the needs of the proposed development in accordance with the LTP parking guidance. The current Residential Car Parking guidance (May 2011) refers to section 8.2 of the 2007 Manual for Streets for advice and guidance on cycle parking, which does not give any clear standards but does suggest that this should reflect the likely level of cycle ownership (using the 2021 census data on the proportion of trips to work made by cycle as a proxy) and that bespoke, secure storage that is

Respondent/s	§	Para / Policy	Matters raised (summarised)	NPG Response (italics = change to NP)
				readily accessible is preferable unless any garages are designed specifically to accommodate cycle parking. Cycle use appear to be very low for work trips (1% in Alderholt compared to an average of 2.5% across Dorset). Add further paragraph and policy insert referencing provision of cycle storage / parking as a means of encouraging greater usage.
Land promoters McIlwain (Site 002)	3.3	Policy 3	Parking provision should be provided in accordance only with the district level parking requirements. The requirement for the parking to be behind the building line is too restrictive, and would be inappropriate as a blanket requirement, but could be rephased as 'where possible' or 'where appropriate'. Similarly, the requirement for no more than 3 on-street spaces in a row is too prescriptive, and there should be allowance within the policy for well-designed alternatives.	The level of parking provision is not dissimilar to the county standards but reflects local car ownership levels at this time (2021) rather than being based on 2001-based projections. The reference to provision being behind the building line includes the words "wherever practicable and in keeping with the character of the area". The reference to 3-in-a-row is simply to ensure that there is a 'break' such as through the inclusion of a street tree, and it is not considered that longer lines are likely to be more 'well-designed'.
Local resident responses	3.3	Policy 3	Consider requirement for 2 (rather than 1.9) cars would be more appropriate / logical, particularly given that the calculation may be an underestimate as many households with 3+ cars may have 4 or more cars. Parking is important, there's too much parking on pavements throughout the whole village.	The guidance is based on the current estimated average. In practice for smaller developments, with rounding this will in practice equate to 2 cars. This can be made clearer in the supporting text. Add to end of 3.3.2 "This figure should be used as the starting point for assessing parking requirements, rounded up to the nearest whole space."

Respondent/s	§	Para / Policy	Matters raised (summarised)	NPG Response (italics = change to NP)
Dorset Council	3.4	Para 3.4.2	Repetition can be attractive (eg The Royal Crescent in Bath – as worded the text conveys that you may be looking for a more organic approach in a village.	This is correct – repetition is considered more applicable to the type of development seen historically in towns, and a more organic approach in keeping with typical village character is what is desired here.
Dorset Council	3.4	Para 3.4.4	This paragraph is a little confusing. It seems to be describing a policy, however this isn't reflected in Policy 4 below. The final paragraph of Policy 4 talks about discretely placing meter boxes, etc. A key difference is that the Policy doesn't mention solar panels. Policy 5 talks about support for solar panels that are in keeping with "local character", whereas para 3.4.4 talks about "the character of the building". From reading the rest of the plan, it is clear that the majority of the village is fairly recent (1970s onwards), and therefore modern-day features (such as meter boxes and solar panels) may not feel out of place. While some features, such as meter boxes, can be placed discretely, this is not so easy with solar panels, particularly considering the benefits these have. Paragraph 164 of the latest NPPF (Dec 2023) tells us to give significant weight to the need to support energy efficiency and low carbon heating improvements to existing buildings (including through installation of heat pumps and solar panels).	Noted — solar panels and air source heat pumps are better addressed more in Policy 5. Policy 4 is intended to note features that can add clutter that detracts from the character of the main façade (in particular), such as meter boxes and lighting / security features. Amend 3.4.4 to read: "In addition, modern-day features (such as meter boxes and security panels) should be clearly shown to demonstrate how these are to be integrated successfully into the design without adding clutter or otherwise harming the character of the building as seen from the surrounding area. Careful consideration similarly needs to be applied to solar panels and air source heat pumps, and this is covered in Policy 5. Amend final paragraph of Policy 4 to remove reference to air-source heat pumps Amend first sentence of 3.5.6 by adding "and placed discretely to avoid harming the character of the building and its surrounds as viewed from the street." Amend Policy 5 to insert 'sensitive' before 'incorporation' for solar and air source heat pumps.
Dorset Council	3.4	Policy 4	Noted and generally supported.	Support noted.

Respondent/s	§	Para / Policy	Matters raised (summarised)	NPG Response (italics = change to NP)
Historic England	3.4	Policy 4	We note and applaud your community's dedication to preserving and enhancing its distinctive historic character through policies designed to identify and protect this, as well as resources aimed at assisting in informed decision making such as the Character Area appraisal and Design Guidance.	Support noted
Land promoters McIlwain (Site 002)	3.4	Policy 4	Larger sites rely upon repeating house forms and designs without appearing to be uniform across the site as a whole, and this is a design element that should not be overlooked, and one which the current policy is unclear on.	It is acknowledged that standard house designs are typically used in large site approach, and to achieve 'variety' they typically use the same forms, sometimes mirrored / rotated, but still obviously repeated. If we are to avoid this then the policy needs to remain strong on this point. Clarify in 3.4.2 that the simple rotation / mirroring of built forms does not resolve the issue of repetition, and include more clearly within Policy 4.
Local resident responses		3.5.3 5.2.2	This wording suggests that green spaces should be accessible, safe and inviting with pleasant seating and shaded areas, whereas the description of Local Green Spaces in 5.2.2 makes clear that they this designation can be applied to private land and does not give any additional public rights of access to these areas.	Section 3.5.3 is intended to apply only to public open spaces, and this can be made clearer. Whilst some public open spaces can be a local green space, not all are, and the same applies vice versa. All of the landowners of the proposed LGS have been consulted as part of the preparation of the Plan. Amend 3.5.3 to more clearly reference the context as applying to green spaces intended for public access.
Dorset Council	3.5	Policy 5	Noted and supported. The NP could also refer to the Sustainability Guidance and Checklist that Dorset Council has recently published, and is now a requirement for planning applications	Support noted, and agreed. Add reference to Sustainability Guidance and Checklist requirements within section 3.5.

Respondent/s	§	Para / Policy	Matters raised (summarised)	NPG Response (italics = change to NP)
			https://www.dorsetcouncil.gov.uk/-/planning-for- climate-change	
Environment Agency	3.5	Policy 5	Whilst noting the inclusion of Policy 5 'Environmental performance and sustainability', we would encourage that neighbourhood plans include a specific policy on climate change. On-going policy reform presents an opportunity to strengthen the role the planning system plays in mitigating and adapting to climate change, and to ensure a fair transition to a low carbon economy. Therefore, your plan should ensure any policies, site allocations and design of development, takes the future challenges of climate change into account.	Climate change has been considered and because of its broad implications is included within the plan in many places as opposed attempting to address this in a single policy. It has influenced: Policies 2 and 9 – which aim to encourage walking / cycling Policy 3 – reference to car charging points Policy 5 – renewable energy and other sustainability requirements for buildings Policy 6 – landscaping with biodiversity and flood risk / sustainable drainage considerations Policies 8 and 10 which aim to support a mix of uses to meet local needs in suitable locations, to help reduce the need for travel. The site allocations have been tested through the SEA process which includes the consideration of climate change. All sites allocated scored the highest in terms of the climate change criteria. It is not clear what aspects a climate change policy could address which are not already covered in the above or through broader local / national guidance.
Natural England	3.5	Policy 5	Reference to provision of bird/bat/bee bricks/boxes is welcomed	Support noted.
South West Water (Bournemouth Water)	3.5	Policy 5	Support the requirement, where practicable, to include the 'collection of surface water to reuse, either through a water butt or rainwater harvesting system'.	Support noted.

Respondent/s	§	Para / Policy	Matters raised (summarised)	NPG Response (italics = change to NP)
Land promoters McIlwain (Site 002)	3.5	Policy 5	The NP should not be covering an element of the building process which is covered by building regulations – this is overly prescriptive and will be likely to duplicate the policy of the emerging Local Plan.	The policy does not set prescriptive standards, and recognizes that there may be exceptions on the grounds of practicability. The policy is supported by Dorset Council.
Land promoters Individual (Sites 010 and 011)	3.5	Policy 5	Does the settlement have the capacity in the local power network to designate EV charging points?	The requirement for EV charging is now part of Building Regulations, and Scottish and Southern Energy were consulted on the Neighbourhood Plan (no response received).
Local resident responses	3.5	Policy 5	Can this policy be strengthened further? E.g. using "must" instead of "should".	Whilst recognising that many people would support a 'stronger' policy, it is recognised that the measures set out may not be practicable in all cases and therefore the policy reflects this. The Council's introduction of their checklist will help in providing clarity on what steps an applicant has taken to address the expectations set out in this policy, to help test whether these were reasonable.
Local resident responses	3.5	Policy 5	Can this policy reference hedgehog highways?	Policy 5 relates to buildings. Policy 6 deals with boundary treatments and whilst para 3.6.6 refers to hedgehog-friendly gates it is acknowledge that this is not made explicit in the policy. Amend Policy 6 to reference hedge-hog friendly boundary treatments.
Dorset Council	3.6	Para 3.6.6	Regarding existing and potential wildlife corridors, the NP could refer to the Eco-networks produced by DERC and shown on Dorset Explorer. https://gi.dorsetcouncil.gov.uk/explorer/?layers=1 4746,14745&basemap=25605&x=411974.58&y=11 2557.56&epsg=27700&zoom=15	The existing eco-networks shown on Dorset Explorer do not currently include any of the more local wildlife corridors that have been created by the network of green spaces, wooded corridors and hedgerows that run through the village. As such it is considered of limited relevance in this regard – but it may help to make this clearer in the text, and

Respondent/s	§	Para / Policy	Matters raised (summarised)	NPG Response (italics = change to NP)
				include reference to the FoE Tree Canopy Map (potentially included as an Appendix – see end) in this regard. Insert before final sentence in 3.6.2 "Whilst much of the area east and north of the village is recognised as being part of the existing ecological network recorded on Dorset Explorer, more local wildlife corridors existing within the village, created by the network of green spaces, wooded corridors and hedgerows that run through and around the village (an indication of this extent of this network can be seen by viewing the tree canopy map in Appendix [number]. This network should ideally be extended."
Dorset Council	3.6	Para 3.6.6	Regarding biodiversity net gain, generally only householder applications and very small applications (less than 25 sqm) are going to be exempt from BNG. Details of exempt developments can be found here: https://www.gov.uk/guidance/biodiversity-net-gain-exempt-developments	Noted – this can be made clearer. Amend final sentence to read "On most developments this is likely to be covered under the requirements for biodiversity net gain under the Environment Act 2021, but some, such as householder applications, will be exempt."
Dorset Council	3.6	Policy 6	Regarding the final paragraph which requires BNG to be maintained for the lifetime of the development. The lifetime of development could easily be 100+ years. Legislation requires BNG to be maintained for at least 30 years and this will be secured through a legal agreement. https://www.gov.uk/guidance/understanding-biodiversity-net-gain	With reference to PINS model conditions (dated 24 Nov 2023), this advises a period of at least five years to enable satisfactory plant establishment and that this may be extended further to reflect the nature of the scheme. Amend final sentence to read "is maintained for a reasonable period, which should be at least 5 years to enable satisfactory plant establishment and, in the case of significant biodiversity net gains, not less than 30 years." and include explanation of 30

Respondent/s	§	Para / Policy	Matters raised (summarised)	NPG Response (italics = change to NP)
			It would be unreasonable / unrealistic to require the maintenance to last longer than 30 years. Consider removing this requirement for lifetime maintenance from the policy.	years minimum management requirement for significant on-site gains, and all off-site gains for BNG under paragraph 3.6.6
Natural England	3.6	Policy 6	This policy is welcomed. In the light of the now legal requirement for Biodiversity Net Gain it may be appropriate for the Plan to consider the identification of areas to which priority should be given for net gain. The plan area is also well resourced in coverage of Ancient Woodland, and consideration should be given to the encouragement of the restoration of planted ancient woodland areas to native broadleaved cover as a contribution to both biodiversity restoration and positive climate change measures at a time of ecological emergency.	Support noted. The matter of off-site BNG will depend on the potential willingness of landowners to offer such opportunities, in the knowledge that this will require them to commit to management of that land in a certain way for at least 30 years. This will require further discussion / negotiation to clarify, and may be something that can be explored through the next view, with the supporting text simply noting this as an option at this point. Include within supporting text reference to potential opportunities for off-site compensatory measures through the restoration of planted ancient woodland areas to native broadleaved cover.
Land promoters Individual (Sites 010 and 011)	3.6	Policy 6	Need to consider that any trees provided will need to be managed, and therefore a blanket TPO on trees provided would not be appropriate. Some areas of trees are managed for a variety of reasons including commercial timber.	The policy is not proposing the imposition of a blanket TPO on any sites / areas. Where a TPO is considered appropriate (which is a decision matter for Dorset Council), this does not prohibit that tree from being managed appropriately, but does provide a check to ensure that inappropriate management or felling is avoided.
Environment Agency	3.6	Policy 6	We are pleased to see that ensuring biodiversity net gain requirements has been recognised and included within Policy 6.	Support noted.
Local resident responses	3.6	Policy 6	The woodland corridor linking Cranborne Heath and Drove End should be recognised as of great	The area of woodland running in a south-westerly direct from Drove End along the parish boundary is

Respondent/s	§	Para / Policy	Matters raised (summarised)	NPG Response (italics = change to NP)
			environmental importance and for potential heathland restoration. Links from this to the Avon Valley are important wildlife corridors which should not be lost.	noted as a priority habitat (deciduous woodland) in the Natural England inventory. There are no proposals to build in this location, and such woodlands that fall within the parish would be protected as a key landscape feature under Policy 17.
Environment Agency	3.6	Other	The Water Framework Directive seeks to: deliver positive and sustained outcomes for the water environment by promoting a better understanding of the environment at a local level; and to encourage local collaboration and more transparent decision-making when both planning and delivering activities to improve the water environment. Neighbourhood Plans provide an opportunity to deliver multi-functional benefits through linking development with enhancements to the environment. You can find more information on the challenges that threaten the water environment and how these challenges can be managed for your plan area in your River Basin Management Plan.	According to the data available, both Ashford Water and Sleep Brook have 'good' ecological status. Having looked at the linked River Basin Management Plan it is not at all clear what, is any, additional actions the Neighbourhood Plan should consider that would be specific to the area. To research this further at this late stage, would appear optional, and given the desire to get a Neighbourhood Plan in place as soon as possible, no further action is proposed.
Dorset Council	4.1	Para 4.1.4, 4.1.19, 4.1.30, 5.1.1	There are several references in the document to household surveys undertaken in 2017 and 2019 (before work on the neighbourhood plan began). No explanation is given about who undertook these surveys until Appendix 1 (para A1.7). These references are therefore confusing for anyone reading the plan from front to back. If the results of these surveys have been used in the formulation of the plan, it might be useful if they could be	The results of these surveys were considered and taken on board in the formulation of the policies. They are reported on in a paper "Alderholt and the East Dorset Local Plan Review" that was published as part of the 24 February 2020 minutes of the Alderholt PC Local plan Liaison Committee. Amend introduction (section 1.2) to reference the surveys and include paper within Appendix 4 (Supporting Documents).

Respondent/s	§	Para / Policy	Matters raised (summarised)	NPG Response (italics = change to NP)
			mentioned in the introduction (under 'What has happened so far'), more clearly referenced with footnotes, and links provided in Appendix 4 (Supporting Documents) to where the survey results can be viewed.	
Dorset Council	4.1	Para 4.1.8 and Policy 7	Comments from the Housing Enabling Team: Para 4.1.8 of the plan states, "A more accurate picture of local need for affordable rented home sizes should be determined through a review of the housing register at the time an application is prepared." If the Neighbourhood Plan omits 4 bedroom houses this could be used at an argument to not provide them. Currently we have 242 households requiring 4 bedroom homes on the housing register with many large families stuck in temporary accommodation due to the limited amount of four bedroom houses being delivered. It should include a mix of 1,2,3 and 4 bedroom units to be determined through a review of the housing register at the time an application is prepared.	The December 2022 extract from the affordable housing register indicated 1 household in need of larger accommodation (requiring a 5 bedroom property). This was still the case as at January 2024 (figures checks with Dorset Council). The Policy is not intended to prohibit 4 bedroom affordable homes to rent if there is a local need for this at that time, but reflects the fact that the data continues to show that the great need is for 1 – 3 bedroom homes. This can be clarified. Amend 4th paragraph of Policy 7 to read: "Affordable home sizes are expected to deliver mainly 1, 2 and 3 bedroom houses in line with Table 1, but the exact mix of affordable rented accommodation should be based on the requirements of eligible households with a local connection to Alderholt parish, as recorded in the Dorset Council affordable housing register at the time the application is considered."
Cranborne Chase National Landscape Partnership	4.1	Para 4.1.11 and 4.1.13	Whilst section 4.1 emphasises the potential impacts of development at Alderholt on the Dorset Heaths and the New Forest, there is no mention of compensation being provided by new development to the NL / AONB for the impacts of additional	Whilst funding for projects to mitigate and/or compensate for the impacts of additional traffic and recreational pressures on the Cranborne Chase National Landscape would be welcomed, the Parish Council has no clear evidence that this is necessary (unlike the other two examples where possible

Respondent/s	§	Para / Policy	Matters raised (summarised)	NPG Response (italics = change to NP)
			traffic and recreational pressures on the designated	harm to the European network of wildlife sites has
			area.	been demonstrated). However this can be
				mentioned and may be a material consideration
				under the LURA 2023.
				Further discussion with the CCNL on this point has
				highlighted that the review of the NL Management
				Plan – to be in place for April 2025 – and the issue
				of compensation may be developed and elaborated
				there. The Management Plan is statutorily adopted
				by Dorset Council setting out its policies for the NL.
				The Alderholt NP could, therefore, reference the
				Management Plan on the dual issues of mitigation
				and compensation.
				Add in additional paragraph in section 5.3: "The
				Cranborne Chase National Landscape Partnership has
				also suggested that consideration may need to be
				given to the impacts of additional traffic and
				recreational pressures on the National Landscape,
				and whether mitigation and compensation may be
				required. This is particularly pertinent in light of
				the new duty, introduced through the Levelling Up
				and Regeneration Act 2023, to seek to further the
				statutory purposes of National Landscapes. The
				duty applies to local planning authorities and other decision makers in making planning decisions on
				development and infrastructure proposals, as well
				as to other public bodies and statutory undertakers.
				It is anticipated that the Government will provide
				guidance on how the duty should be applied in due
				course, that this issue may well be covered in the
				next iteration of the Cranborne Chase Management
				make restraction of the Grandorne chase management

Respondent/s	§	Para / Policy	Matters raised (summarised)	NPG Response (italics = change to NP)
				Plan (2025), and will be a material consideration in decision making."
Natural England	4.1	Para 4.1.17	It is incorrect to say that excessive nutrient enrichment is due solely to sewage as the highest proportion comes from agricultural sources which act in-combination with nutrients from STWs. The text should be adjusted. Following the full enactment of the Levelling Up and Regeneration Act 2023 it is likely that the nutrient offsetting requirements will change as lower discharge levels at STWs are required.	Noted. The text was no intended to imply that it was the sole reason, but rather a contributing factor to the harm – particularly given that the cumulative impact is considered to be significant. Amend text by inserting "one of a number of factors" and reference LURA-based anticipated changes.
Dorset Council	4.1	Policy 7	Noted and supported.	Support noted.
Environment Agency	4.1	Policy 7	We are pleased to see that nutrient neutrality in relation to the River Avon SAC has been recognised and included.	Support noted.
Natural England	4.1	Policy 7	The indicative housing target of 192 is in principle agreeable to Natural England, however whilst the two larger developments 44 and 89 are approved subject to providing mitigation, and provision of further heathland mitigation as part of Policy 14, there could still be a shortfall in mitigation provision over the plan period. Natural England advise that the plan group consult the Council forward planning officers about how best to address this matter.	Following discussions with Natural England and Dorset Council, the level of development is clarified as up to 192 dwellings based on: - Alderholt Surplus Stores, Daggons Road pp 3/11/0558/REM granted 24/03/2015 for 89 dwellings - Land north of Ringwood Road pp 3/19/2077/RM granted 14/07/2023 for44 dwellings (net) - 58 Ringwood Road pp P/RES/2023/00142 pending for 4 dwellings - Alderholt Nursery, East of Ringwood Road, NP Policy 12 for (about) 20 dwellings

Respondent/s	§	Para / Policy	Matters raised (summarised)	NPG Response (italics = change to NP)
				 Paddock South of Daggons Road, NP Policy 13
				for (about) 15 dwellings
				 Land South of Blackwater Grove, NP Policy 14
				for (about) 15 – 20 dwellings
				In addition, it is possible that additional dwellings
				may come forward through windfall (infill)
				development within the village envelope. Based on
				the 5 year average (2018-2023) this could be in the
				region of 5 dwellings per annum, or 30 dwellings
				for the period 2028 – 2034. These windfall sites
				would also require mitigation. At the current time,
				there is a single pending application for 1 dwelling
				on land at South Lodge, Daggons Road
				(P/FUL/2023/03371) – whilst this is outside of the
				village envelope, it could potentially be approved if
				mitigation can be secured prior to the
				Neighbourhood Plan coming into effect.
				There is also an application for up to
				1,700dwellings on land to the South of Ringwood
				Road which was refused planning permission in July
				2023 (P/OUT/2023/01166). This decision has been
				appealed, but given the refusal and proposals
				within the plans to provide mitigation, this
				application has not been included in the above
				assessment.
				In terms of mitigation, the following projects are
				identified:
				HIP at Alderholt Surplus Stores, Daggons Road
				(planning application reference

Respondent/s	§	Para / Policy	Matters raised (summarised)	NPG Response (italics = change to NP)
				3/11/0558/REM) - within the northern part of
				the site currently being developed
				 High Wood SANG (planning application
				reference 3/20/1732/FUL), currently linked to
				delivery of Land north of Ringwood Road
				 HIP on Land South of Blackwater Grove, 2ha
				site proposed as part of NP Policy 14.
				Whilst the above should be sufficient to mitigate
				the extant planning consents and site allocations, it
				is accepted that the mitigation measures need to
				come forward in a timely manner and may need to
				be revisited should the rate of past infill windfall
				development continue / increase further.
				Natural England have advised that adapted wording
				(using a similar approach to that agreed in the
				latest Proposed Supplementary Main Modification
				SMM 43 to policy H8(e) (Purbeck Local Plan), would
				address this potential risk, and that the following
				modifications removes their objection on this
				point.
				Following further discussion with Dorset Council
				and Natural England, it is also suggested that the
				supporting text and policy are updated in respect of
				reference to The Dorset Heathlands Interim Air
				Quality Strategy. Insert the following paragraph at the start of the
				HRA section of Policy 7:
				The impact of proposed development on the
				national site network (including European sites),
				alone or in combination with other existing and
				proposed development, will be screened for likely

Respondent/s §	§	Para / Policy	Matters raised (summarised)	NPG Response (italics = change to NP)
Respondent/s §	Ø .	Para / Policy	Matters raised (summarised)	significant effects under the Conservation of Habitats and Species Regulations (amended) (EU exit), 2019 and/or any equivalent relevant legislation or regulations. Where there is a probability or risk of a significant effect, the proposed development will be subject of an appropriate assessment (taking into account the lifetime of the development). Development proposals should, therefore, be accompanied by information reasonably required to undertake an appropriate assessment, and demonstrate how the development will avoid or otherwise mitigate any adverse impact on the integrity of any relevant site(s) in the national site network. Delete reference to "a project level Habitats Regulations Assessment" in the next paragraph (to avoid duplication) and include reference to the requirements of the Dorset Heathland Air Quality Strategy. Amend second bullet of 4.1.11 with the insertion of "including any planning applications where there is a net gain in homes" Amend supporting text (4.1.12) to read as follows: The following Heathland Infrastructure Projects are currently identified, and, together with Strategic Access, Management and Monitoring, are expected to be sufficient to mitigate the likely impact on the heathland area arising from the amount of housing development anticipated during the plan period: • HIP at Alderholt Surplus Stores, Daggons Road (planning application reference

Respondent/s	§	Para / Policy	Matters raised (summarised)	NPG Response (italics = change to NP)
				 High Wood SANG (planning application reference 3/20/1732/FUL) HIP on Land South of Blackwater Grove (Policy 14) This mitigation will need to be delivered in a timely fashion, and landowners are expected to work together, potentially purchasing 'credits' from the respective HIP / SANG landowner to secure their delivery, or to agree suitable alternative provision with Natural England. Applicants should therefore assist Dorset Council with information regarding the contribution that their site will make towards the proportionate delivery of these mitigation projects. Add additional paragraph to highlight requirement the Dorset Heathlands Interim Air Quality Strategy.
Cranborne Chase National Landscape Partnership	4.1	Policy 7	The draft NP seeks to accommodate some 50 additional dwellings, including affordable housing. That seems to be more than enough if the village is to retain its village character, distinctiveness, and cohesiveness. The AONB Management Plan 2019-24 is relevant, not least because it is statutorily the adopted policies of Dorset Council for this designated area. As the acknowledged housing need in and around this NL / AONB is for affordable dwellings that aspect of the NP is welcomed. The Partnership is very concerned regarding the higher levels of development being promoted in the Parish, which will increase traffic westwards into the NL / AONB and the historic village of Cranborne which is already significantly congested. That additional traffic would impact adversely on key	Support noted.

Respondent/s	§	Para / Policy	Matters raised (summarised)	NPG Response (italics = change to NP)
			characteristics of the NL / AONB, such as tranquillity, and put at risk the road verges and the sense of place of the relatively peaceful country lanes. The scale of extension of the village envelope does seem to be of an appropriate scale to achieve the retention of the village character encapsulated in the vision.	
Land promoters McIlwain (Site 002)	4.1	Policy 7	Question whether the Surplus Store site should be included in the supply calculations, only due to the fact that the site has had at extant permission in place for a number of years and does not appear to be coming forward for delivery in a timely manner.	target applies for a 17 year period (i.e. 5 additional years) and therefore would be reduced if applied to the NP period of 2022-2034. Furthermore, this target is likely to be exceeded given: - Extant consents for 138 new homes as of April 2022. - Site allocations totalling about 50 – 55
Land promoters Highwood (Site 006)	4.1	Policy 7	The most recent planning strategy, the Reg.18 Plan identified a potential level of housing for Alderholt expressed as two possible options: 1. around 300 new homes and 0.25ha commercial and 2. significant expansion – comprising a series of sustainable urban extensions around the settlement to create a self-contained 'town' (to be quantified). Appendix 2 of the Local Plan outlines a minimum 192 dwellings for Alderholt, but with an asterisk noting that there is an optional additional site for the village. The NP should make provision for more homes than is currently proposed to be considered to meet the Basic Conditions in this regard.	
Land promoters Dudsbury Homes (Site 007)	4.1	Policy 7	The Neighbourhood Plan should have properly considered the potential of larger scale growth and revisions to the village which are capable of delivering sustainable development.	

Respondent/s	§	Para / Policy	Matters raised (summarised)	NPG Response (italics = change to NP)
Land promoters Commercial Freeholds Limited (Site 009)	4.1	Policy 7	It is suggested that the NP should seek to slightly exceed the figure of 'a further 50 dwellings' to ensure appropriate commitments are made to meet this need in full. Site 009 is capable of delivering approximately 50 homes, higher than currently proposed in the NP.	consider both the Local Plan target (which is expected to be confirmed in 2026) and whether any further allocations may be necessary. This could be clarified in the section on monitoring and review. Amend 1.2.14 to reference that the plan (and housing target) should be reviewed within 5 years of the Plan being made, in order to consider both the Local Plan target (which is expected to be confirmed in 2027) and whether any further allocations may be necessary
Land promoters Individual (Sites 010 and 011)	4.1	Policy 7	There are few suitable residential development sites in Dorset - Alderholt is fairly unique in that the village could be allowed to grow to make it sustainable. The Surplus Stores site has had planning permission granted on it for a long time — if this is excluded from the housing numbers there appears to be a shortfall.	
Land promoters McIlwain (Site 002)	4.1	Policy 7	Question the need for the habitat regulation requirements to be repeated within the NP. These are national requirements and it seems unnecessary to be included in this level of plan; it is a duplication of process. The inclusion of reference to the NFNPA mitigation scheme also creates confusion. Dorset Council is the competent authority for all assessments and legal agreements and mitigation strategies will need to be secured through them.	The Parish Council has been guided by Natural England's advice on this matter.
Land promoters Highwood (Site 006)	4.1	Policy 7	The ANP approach to Housing expressed through Policy 7 will not provide the affordable housing required to meet local need identified in household surveys. Option 1 of the DCLP outlined that 300 dwellings could be required at Alderholt. At 35% affordable housing, this would deliver 105	Affordable housing needs are difficult to quantify with precision as these change over time, with households falling in / out of need and take-up of the existing stock. The 2019 household survey results were based on the question "Is someone in your home (or immediate family living away) likely

Respondent/s	§	Para / Policy	Matters raised (summarised)	NPG Response (italics = change to NP)
			affordable dwellings for the village. The ANP as drafted will not deliver anything near that level of affordable housing.	to require an affordable home in the Alderholt area in the next 10 years?" and therefore was based on a degree of speculation and could include double counting. This can be clarified. The following paragraphs go on to consider more recent evidence on affordable housing need. The housing target has been agreed with Dorset Council, and whilst a greater level of housing would include more affordable housing, Alderholt is not well placed for large-scale growth given its lack of transport links, local facilities and employment, and a greater scale of growth would also be less compatible with the objectives of protecting and retaining the character of the village and the intrinsic beauty and enjoyment of the countryside and approaches to Alderholt. Amend A1.9 to further clarify the basis of the survey responses.
Land promoters Macra Ltd (Site 006a)	4.1	Policy 7	The downside of all dwellings being M4(2) is that these houses are not necessarily any bigger, so space that may be used for storage or living space is used for accessibility. Most people do not need an M4(2) specification home so lose space in this way. A proportion of 30-50% M4(2)dwellings may be more practical.	As announced in July 2022, the Government intend to mandate the current M4(2) (Category 2: Accessible and adaptable dwellings) requirement in Building Regulations as a minimum standard for all new homes. This policy provides an interim requirement for this to be achieved where practicable.
Land promoters Dudsbury Homes (Site 007)	4.1	Policy 7	It is noted in the Appendix to the Plan that the 138 dwellings already committed in Alderholt are forecast to deliver just 7 affordable homes (5%), which suggests that the proposed allocation will be unlikely to deliver any affordable homes at all.	The reduced provision of affordable housing on the Surplus Stores and Ringwood Road sites are specific to those sites and there is no reason to suggest that such exceptional viability issues will be raised going forward. The Parish Council has liaised closely with

Respondent/s	§	Para / Policy	Matters raised (summarised)	NPG Response (italics = change to NP)
				the relevant landowners, and specifically asked for them to respond on this point. All three have confirmed that they have not identified any issues at this point (Regulation 14) that would raise viability concerns or require a reduction in the amount of affordable homes proposed.
Land promoters Commercial Freeholds Limited (Site 009)	4.1	Policy 7	Whilst aspects of this policy area supported (the overarching spatial strategy; 50/50 provision between rented and intermediate tenure to support greater affordable home ownership; and focus on 1 – 3 bedroom properties for affordable housing needs) it is not considered appropriate to seek to restrict the open market home mix in line with Table 1 as this will impact on the flexibility of developers in respect of individual sites and in relation to the matter of viability and changes in economic circumstances, and the policy should be worded to make clear that the mix of both affordable and open market homes is not prescribed / fixed.	The policy as worded does contain a degree of flexibility, but is intended to provide clear guidance on the broad mix of homes expected based on the evidence available. Should new evidence come to light it will be open for any applicant to put this forward as a material consideration if they consider an alternative mix would be more appropriate. Whilst viability is a consideration, Government guidance in the NPPG is clear that "it is important for developers and other parties buying (or interested in buying) land to have regard to the total cumulative cost of all relevant policies when agreeing a price for the land. Under no circumstances will the price paid for land be a relevant justification for failing to accord with relevant policies in the plan." The Parish Council contacted the site promoter to offer them the opportunity to submit evidence of viability issues (https://www.gov.uk/guidance/viability) – to which they responded that they were not raising viability issues with respect to Land at Blackwater Grove, but their comment was in regard to possible unknown issues that could render adherence to the

Respondent/s	§	Para / Policy	Matters raised (summarised)	NPG Response (italics = change to NP)
				mix unachievable. This could, for example, arise if the SANG provision on their site was expected to be wholly funded through their development (with no contributions from other sources, as anticipated). On this basis, in the absence of there any obvious viability issues, it remains appropriate for the policy to provide clear guidance on the expected housing mix, but the supporting text can clarify that viability reasons may be used to vary. To include reference to viability in supporting text (and explanation that any cost implications arising from the housing mix should be taken into account in the purchase price).
Local resident responses	4.1	Policy 7	Range of views expressed, including scepticism that developers will build any affordable housing (given reduction on recent sites due to viability), and suggestions that the number of homes overall should be limited.	Whilst viability is a material consideration, the land value should be based on a clear understanding that there are policies in place requiring affordable housing provision. The sites are of a size to deliver affordable housing, and overall number is based on the housing target assessment set out in Appendix 1. The inclusion of these matters in an up-to-date Neighbourhood Plan provides the best opportunity to see these aspirations delivered.
Dorset Council	4.1	Policy 8	Whilst the intentions behind the policy are understood, it is uncertain how this will be assessed and what would be reasonable to expect, in particular requiring new residential development to be convertible to retail and requiring it to provide suitable customer parking. What does this mean in practice? E.g. does there have to be a	It may be helpful to explain the likely requirements in more detail. These should be based on the typical requirements of a premises falling within Class E (as this is the main use class for most High Street premises), and would include: the ability to readily convert the ground floor to provide a readily accessible workspace that can

Respondent/s	§	Para / Policy	Matters raised (summarised)	NPG Response (italics = change to NP)
			front room with a minimum floorspace and shopfront type window? The level of customer parking may differ depending on the nature of the business.	accommodate and attract customers (whether this is a shop, salon or another use), back office area / stockroom and staff / customer toilets. With reference to Fordingbridge (business rate data) the
Land promoters Macra Ltd (Site 006a)	4.1	Policy 8	Having to future proof houses for conversion will have a negative effect on the character of the entrance to the village; as these houses would need to effectively have shop fronts and more parking provision. This site may be better laid out with a soft frontage onto Daggons Road formed through front facing houses with green space, footpaths and trees.	rateable floor areas for shops and similar premises in that town is typically around 65sqm (median),
Land promoters Dudsbury Homes (Site 007)	4.1	Policy 8	Daggons Lane is a poor location for new services and will likely encourage more car trips even by local residents given the distance of the location from much of the housing in the village. Furthermore, there is no certainty that infill development will create some sort of retail or commercial frontage, any infill which does occur is likely to be very small scale and will not deliver a commercial element at all.	Disagree that the indicated area is a poor location — as explained in 4.1.21 most of the existing provision is located along Daggons Road / Station Road and at the junction with Ringwood Road, and it is this part of the village that formed its historic base and continues to act as the village centre / high street. Creating a 'new' village centre away from this area would not be on the main through route and would have little regard the village's historic character.
Local resident responses	4.1	Policy 8	Whilst broadly supported there was some scepticism expressed over whether this policy was realistic.	Whilst it is accepted that this is an enabling policy to encourage such development and will depend on opportunities arising within this area. However by setting out the vision and aspiration this does raise awareness and its success and possible

Respondent/s	§	Para / Policy	Matters raised (summarised)	NPG Response (italics = change to NP)
				further actions can be considered through a future review of this plan.
Dorset Council 4	1.1	Policy 9	Noted and supported.	Support noted.
Natural England 4		Policy 9 Policy 13	Support the proposed recreational path/cycle link east from Alderholt towards Fordingbridge. Object to the proposed Trailway route to the west of Alderholt as the route passes through several parts of Cranborne Common SSSI, SPA, SAC and Ramsar. The plan presents no evidence or assessment which indicates how recreation related impacts can be avoided, despite proposing a direct route into the designated sites from the settlement. In the absence of any information to conclude otherwise the western link should not be proposed, although the Plan may still indicate an intention to explore further westwards options during the plan period. A similar adjustment needs to be made to Para 4.2.12 and Policy 13 in relation to the Trailway. The westwards extension should be considered as uncertain at this time.	Support of eastward link noted. Note concerns raised regarding the westward link, and whilst this was recognised in the draft Plan (4.1.24 and Policy 9), agree that these can be 'downgraded' for the part of the track extending beyond the western extent of the village to a feasibility project at this stage. Natural England have advised that the following modifications removes their objection on this point Amend map as follows: Sufeguarded Trailway Route PARISH P

Respondent/s §	§	Para / Policy	Matters raised (summarised)	NPG Response (italics = change to NP)
Respondent/s §		Para / Policy	Matters raised (summarised)	bringing forward this project. A westerly link towards Verwood, whilst desirable, could increase recreational pressures on Cranborne Common (an important part of the Dorset Heathlands), and Natural England have advised that further work is needed to show how such harm could be avoided. As such this west-bound route, beyond the village, is not shown, pending further feasibility work. The potential route within the village west of Daggons Road is shown on the map to indicate the future connection from that may be achieved as a result of the site allocation proposed under Policy 13, but this should not be provided without ensuring that this link would not result in walkers continuing along the old railway track to the west (unless it is demonstrated that this would not result in harm to the Dorset Heathlands)." Amend second paragraph of Policy 9 to read: "Any proposals to extend the trailway west of Daggons Road will need to be supported by a project-level Habitats Regulations Assessment, demonstrating that the impacts of any potential increase in recreational footprint on the Dorset Heathlands are adequately mitigated" Amend Trailway Project by the addition of: "This will include further feasibility work, particularly with regard to any westward extension towards Verwood, given the need to avoid harm to Dorset heathlands." Amend Policy 13 to refer to "Future connections through land to the south to provide the potential for pedestrian / cycle links to the Trailway, if this is

Respondent/s	§	Para / Policy	Matters raised (summarised)	NPG Response (italics = change to NP)
				extended westwards from the village, should be included within the design of the layout." And update the supporting text accordingly to reference that this route 'may' run to the south and is subject to further feasibility work.
Cranborne Chase National Landscape Partnership	4.1	Policy 9	The proposal for the Trailway recreational link could, in addition to its intrinsic benefits, divert the recreational pressures of new residents from the public rights of way and those that lead into this NL / AONB. We do, therefore, encourage that project.	Support noted.
Land promoters McIlwain (Site 002)	4.1	Policy 9	My clients are happy to support the provision of the trailway as a public benefit, but as a land owner of some (not inconsiderable) proportion of the track, they would wish to see the wider benefits of the trailway being explored; the trailway has the potential to become a very sustainable and safe route between settlements for pedestrians and cyclists. As such, future consideration should be given to opening up the land along the route of the trailway (which is in close proximity to the village) to facilitate bringing forward the wider aims of opening up the route and delivering a benefit to the public.	Noted. This is a long-term project and it is helpful to know that there would be willingness to consider access to sections of the Trailway. Further discussion on how this may be facilitated will be welcomed, the results of which may influence the future review on the NP.
Land promoters Highwood (Site 006)	4.1	Policy 9	Land at Cross Farm incorporates the railway embankment along which the proposed Trailway will pass through the site along it's northern boundary. Highwood (Site 006) are uniquely placed to be able to deliver this significant first stage of the Trailway Project to the benefit of the village and wider community along with improvements to	Noted. This is a long-term project and it is helpful to know that there would be willingness to consider access to sections of the Trailway. Further discussion on how this may be facilitated will be welcomed, the results of which may influence the future review on the NP.

Respondent/s	§	Para / Policy	Matters raised (summarised)	NPG Response (italics = change to NP)
			the wider public rights of way network as part of development proposals for Cross Farm.	
Dorset Council	4.1	Policy 10	Noted and supported.	Support noted.
Land promoters Dudsbury Homes (Site 007)	4.1	Policy 10	The small level of employment proposed, coupled with the overall low level of growth, is very unlikely to be achieved	There is no employment land target set for the area. The policy is supportive of employment in line with the requirements of the NPPF, but given that Alderholt is not well connected and is not identified for employment investment it is accepted that the scale of development likely to take place will depend on local entrepreneurs. There is no evidence to suggest that the take-up of employment land will be magically 'cured' by the scale of housebuilding proposed under the Dudsbury Homes scheme or that it would provide more jobs than the growth in population.
Land promoters Individual (Sites 010 and 011)	4.1	Policy 10	Employment within / close proximity to Alderholt will allow it to maintain itself as a self-contained community - the policy as currently proposed is too restricted.	Disagree – the policy does not restrict employment development provided that it is of a nature and scale appropriate to its location.
Local resident responses	4.1	Policy 10	Whilst broadly supported there were some concerns about potential noise / light pollution and traffic impacts from additional employment that may be to the detriment of the rural character of the area.	These issues are intended to be covered by the policy criteria, as noise / light pollution would be significant adverse environmental impacts — however this can be clarified. Amend policy and supporting text to clarify that adverse environmental impacts may include noise / light pollution.
Dorset Council	4.2	Other	Comments from the Transport Planning Team: Due to the scale of development included within the Neighbourhood Plan, there is limited scope to	Noted – however in order for this to be effective, further work is likely to be needed on project

Respondent/s	§	Para / Policy	Matters raised (summarised)	NPG Response (italics = change to NP)
			improve facilities and transport links. However, we would push that the Neighbourhood Plan maximises the opportunity to secure developer funding from the allocated sites to contribute towards local transport improvements. This could include contributions towards community transport, where feasible, and/or towards The Trailway Project.	costings / feasibility. This is considered more appropriately tackled through a future review.
Dorset Council	4.2	Para 4.2.2	"The village envelope has been updated to include these sites Whilst these extant sites are not included as specific allocations" — it is confusing in this context what is meant by "these extant sites". The sites are labelled as "existing permission" on Map 10, but this needs to be made clearer in this paragraph as without further explanation it appears to be referring to the sites listed directly above. A table of extant sites is provided below A1.23 which could be referred to or the table copied into this section.	Noted and need for clarification agreed. The first sentence refers to the preceding site allocations, and it is the second sentence that needs to address the extant sites. Amend 4.2.2 to explain more clearly that the sites with extant planning consent, known as Surplus Stores and Hawthorns (as shown on Map 10), are not included as specific allocations because
Environment Agency	4.2	Policy 11 - 14	Where your plan proposes development or promotes growth, we recommend early consultation with the relevant water company. Your plan should determine whether there is (or will be prior to occupation) sufficient infrastructure capacity available for wastewater and water supply services, that will not impact on the water environment.	See South West Water response confirming that the level of development proposed can be accommodated within the existing water supply network and infrastructure.
Historic England	4.2	Policy 11 - 14	We note that 3 sites are proposed as site allocations (policies 12, 13 & 14) and that the extension of the village envelope is proposed in	The advice on heritage matters included within the site options assessment and subsequently through the SEA has been followed, and the Conservation

Respondent/s	§	Para / Policy	Matters raised (summarised)	NPG Response (italics = change to NP)
			order to accommodate them (policy 11). It will be important to ensure through the site allocation and assessment process via the SEA that these proposals take appropriate account of relevant heritage assets, and in conformity with overarching national and local planning policy avoid causing harm to the historic environment.	Team's responses to this consultation have also been considered and where possible followed (see relevant Dorset Council points).
National Highways	4.2	Policy 11 - 14	Having reviewed the plan's proposed policies, we consider that these are unlikely to lead to a scale of development that would adversely impact on the safe and efficient operation of the SRN. We therefore have no specific comments to offer.	Noted.
South West Water (Bournemouth Water)	4.2	Policy 11 - 14	The level of development proposed can be accommodated within the existing water supply network and infrastructure. Any potential future upgrades required to accommodate, particularly large-scale proposals, would require assessment, and allocation of relevant funding not currently included within the current business plan. South West Water is currently carrying out a detailed study of the growth in the Alderholt area which will confirm the design and timings of any infrastructure upgrades required to the water distribution network - if the development Land South of Ringwood Road goes ahead of circa 1,700 dwellings, then work will be required to the water distribution network along Ringwood Road which could take up to 18 months to install once construction has commenced.	Noted.

Respondent/s	§	Para / Policy	Matters raised (summarised)	NPG Response (italics = change to NP)
Dorset Council	4.2	Policy 11	Generally support, however the wording is a little confusing. The policy appears to be saying that the revised village envelope defines the extent of the smaller hamlets, but this isn't the case (it defines the extent of the main village, and everything else in the parish is classed as 'countryside').	Support noted and need for clarification agreed. Amend Policy 11 as follows: "The village envelope boundary, which defines the extent of the village (in policy terms) as distinct from the wider countryside (including the smaller hamlets), is updated"
Natural England	4.2	Policy 11	No objection.	Noted.
Local resident responses	4.2	Policy 11	Whilst broadly supported there were some concerns about the loss of greenfield sites and that the village was already 'big enough'.	If the Neighbourhood is to be effective it has to be based on an understanding of housing need and seek to meet such needs. Where insufficient brownfield sites exist to meet this need (as is the case in Alderholt) this will result in some greenfield development. The issue is whether these choices are undertaken through a Neighbourhood Plan, or left to the Local Plan policies. The Parish Council have opted for these decisions to be made locally on where development should happen, taking on board the latest evidence of housing needs.
Dorset Council	4.2	Policy 12	Noted and supported.	Support noted.
Land promoters McIlwain (Site 002)	4.2	Policy 12	In broad agreement with the policy and the parameters it sets. The provision of onward connection to the community facilities at the Recreation Ground would be provided where feasible, and this element should be reflected in amended wording of the policy to 'where feasible/possible', if – for whatever reason – this might not be achievable.	Agree that it would be appropriate to acknowledge that this is subject to feasible but also make clear that if not provided, the developer must demonstrate that they have made best endeavours to achieve such links. Amend policy by addition of "if feasible" at the end of the fourth paragraph. Include additional explanation in supporting text that the developer will be expected to explain what negotiations have taken place if no link, or a sub-standard link is

Respondent/s	§	Para / Policy	Matters raised (summarised)	NPG Response (italics = change to NP)
				proposed, to show that they have made their best endeavours to secure this at a reasonable cost.
Land promoters Highwood (Site 006)	4.2	Policy 12	The Site Assessment was on the basis of no employment proposed at this site, yet the consultation boards Autumn 2023 factored in employment and the proposed NP policy does not mention employment at all. The public consultation votes are therefore questionable for this site as the residents voted towards a scheme that was before and after consultation never going to deliver employment land. Cross Farm will deliver employment. The Site Assessment acknowledges the scheme will likely not deliver policy-compliant affordable housing due to it being brownfield land and due to possible viability issues. Cross Farm will deliver affordable housing as per policy.	The potential for some employment was considered, but given the location of this site, nature of the road network in this location and higher base land value, the draft plan has not included employment as part of the proposed mix. The public response to this has been further tested through the Regulation 14 consultation. The site is former Nursery land (and therefore not brownfield per se) and the Parish Council have contacted the site promoter to check whether there are any viability issues, and they have confirmed their commitment to delivering the affordable housing in line with the policy requirements.
Land promoters Commercial Freeholds Limited (Site 009)	4.2	Policy 12	The capacity of this site needs to be assessed and may need to be reduced in order to provide an acceptable sustainable drainage system. It is also some distance from the centre of the village and residents are likely to walk along Ringwood Road (an unsafe walking environment) as this would be more direct than through the alternative routes proposed. Site 009 is capable of delivering a greater quantum of housing and would represent a more sustainable development consistent with the objectives of the NP in a manner that would consolidate the village and not lead to development extending more	The Parish Council contacted the site promoter in respect of these matters. In terms of drainage, they state that the site has never flooded and does not suffer from standing water, even in periods of heavy rainfall. It has a ditch which runs around the perimeter of the site at present and any additional swales or other measures are capable of being incorporated into the site design without impacting on overall numbers. The site has the potential for two routes of access as identified in the Plan, and ideally both of these will be provided for maximum connectivity. This involves Parish Council land (who have endorsed the Neighbourhood Plan) as one

Respondent/s	§	Para / Policy	Matters raised (summarised)	NPG Response (italics = change to NP)		
			gradually out into the countryside to the south of the settlement.	option, and a third party for the second option, who have also indicated that they are happy to		
Local resident responses	4.2	Policy 12	Main concerns relate to the increase in traffic along Ringwood Road which is narrow with no footpath and becomes flooded to the south. One comment queried location of the access into Broomfield Drive.	connect both sites for the benefits of all resident Given that facilities within the village stretch alor the length of Station Road, some will be closer an some less close that alternatives, and residents of site 009 could likewise tend to use Ringwood Roa as the most direct link to the sports facilities.		
Dorset Council	4.2	Para 4.2.14	The paragraph says that commercial uses can be provided both adjoining the garage site and along the road frontage, however Policy 13 appears to say that employment uses should be on the road frontage only.	Noted – the Policy is not intended to prevent the area adjoining the garage being considered for employment. Amend Policy wording to read: "The location of employment areas should be on the road frontage in line with Policy 8 (The Village "High Street") and may also include the area adjoining the garage site."		
Dorset Council	4.2	Policy 13	Noted and supported.	Support noted.		
Land promoters Macra Ltd (Site 006a)	4.2	Policy 13	As landowner we are very supportive of this Policy and the draft allocation of this site. We believe it constitutes natural infill within the village form, at an appropriate scale and it will enhance the entrance to the village from the west. It provides a great opportunity to deliver much needed housing and employment on the high street.	Support noted.		
Local resident responses	4.2	Policy 13	 Main concerns raised relate to: flood risk (adjoining landowner, Alderholt Motors, cites high water table and regular flooding in recent years (the site is not flat) that already impacts on their business and Churchill Close) – including how the changes in site level 	The Parish Council contacted the site promoter in respect of these matters. In terms of flood risk / drainage, they provided a flood risk note by Condon Drew Associates Ltd, that notes that site is within an area of possible groundwater susceptibility, and any flooding is likely to be		

Respondent/s	§	Para / Policy	Matters raised (summarised)	NPG Response (italics = change to NP)
Land promoters Commercial Freeholds Limited (Site 009)	4.2	Policy 13	will be dealt with given the site frontage is below the main road. compatibility with the existing business (given there are already noise complaints from residents of the properties along Jubilee Court). further removal of trees including mature oaks (in addition to those removed in 2020) loss of attractive paddock as part of the 'entrance' to the village (as well as from nearby homes) impact on wildlife (including bats and owls seen locally) increased traffic and parking on the main road, and poor visibility, causing highway safety issues lack of infrastructure to support further development. The spatial implications of the mixed use, public open space and infrastructure requirements such as drainage make it unrealistic for this level of development to be delivered on a site of this size. The need to consider the root protection areas of the trees along the site boundary will further reduce the developable area. Site 009 is capable of accommodating any surplus capacity as a result.	perched water atop a clay layer that lies beneath the topsoil. They have provided a concept drainage strategy (based on a detailed topographic survey) to indicate how utilising positive discharge from the site should result in betterment in terms of flood risk both on and off the site. Foul flows will be discharged via gravity sewer and connected into an existing chamber in Daggons Road. The site promoter has discussed options for access with the Highways Authority and can confirm that they do not need to remove any trees to achieve this, and that sufficient parking provision can be made within the site. The nature of employment proposed falls outside of B2 (heavy industrial) use and would be compatible with a residential area — and may indeed provide a 'buffer' between any residential and Alderholt Motors. Whilst the paddock is acknowledged to be an attractive green space, this does not over-ride the other factors in favour of this location which is broadly supported by the community as appropriate for development. The biodiversity net gain requirements will ensure that any impact on local species will be more than compensated for. An indicative site layout plan has been provided, and whilst they layout is not endorsed by the Parish Council, it does indicate that the site should have adequate capacity to deliver the quantum of development proposed.

Respondent/s	§	Para / Policy	Matters raised (summarised)	NPG Response (italics = change to NP)
				Update supporting text to referent that initial flood risk evidence has been provided that indicates how the site should decrease flood risk both on and off the site
Dorset Council	4.2	Para 4.2.15	"Which is not currently shown as adopted highway" – would it be more accurate to simply say "which is not currently adopted highway"? Do you know if there are plans for the highways authority to adopt this road?	The site promoter has confirmed that they hold the required land to upgrade the route to adoptable standards with a carriageway width consistent with the initial section of Blackwater Close supporting two way traffic. Agree point of clarification on current status and potential to upgrade the access to adoptable standards.
Dorset Council	4.2	Para 4.2.18	Refers to "9 Blackwater Close" but I think this should be "9 Blackwater Grove"	No – this is the large site at the eastern end of Blackwater Grove that backs onto the development site. Whilst the landowner has not current intention of developing the land, it clearly provides a potential future brownfield option.
Dorset Council	4.2	Policy 14	Noted and supported.	Support noted.
Natural England	4.2	Policy 14	This site is known to support at least two species of protected reptiles. The proposed mitigation project at this site is of a suitable scale for the number of dwellings indicated. The configuration of the area will need to be informed by an ecological survey. It is likely that the area supports breeding birds and may also be of importance for bats and SPA birds. The policy wording should be adjusted to accessible natural greenspace.	Noted – suggest amending text to reference these points. Add the following to the start of the supporting text on ecology "This site is known to support at least two species of protected reptiles. Any areas that support breeding birds may also be of importance for bats, and will need to be considered with reference to the Dorset heathlands (as one of the reasons for its significance related to breeding birds such as the European nightjar and Dartford warbler). "

Respondent/s	§	Para / Policy	Matters raised (summarised)	NPG Response (italics = change to NP)
Local resident responses	4.2	Policy 14	 Main concerns raised relate to: flooding impacting on adjoining properties (where there have already been incidences of groundwater flooding) and given the sloping nature of the site towards the village. impact on wildlife (including hedgehogs, slowworms, bats and owls seen locally) – at the current time the site is regenerating with many saplings etc that will mature into trees unsuitable nature of the access into Blackwater Close and Blackwater Grove. There have been many times that local services have not been able to access this road due to the amount of cars parked along the small close in Blackwater Close with bins not being emptied The houses in Blackwater Grove have very limited parking and therefore there is a lot of on road parking. The Blackwater Close junction is often used by public to do a 3 point turn in. Blackwater Grove is used by horseriders and dog walkers as a bridleway. 	The Parish Council contacted the site promoter in respect of these matters. In terms of flood risk / drainage, there is no evidence of surface water risk on the Government flood maps. Whilst Dorset Council's mapping indicates that a small part of the site may be susceptibility to groundwater flooding, this risk can be dealt with through the layout and drainage strategy. The biodiversity net gain requirements will ensure that any impact on local species will be more than compensated for. With regard to access, Dorset Council officers have confirmed that the vehicular and pedestrian access options proposed are appropriate, and may be able to accommodate additional development (although this would need to be further assessed). Amend reference to access to note Dorset Council's response to access concerns.
Land promoters Highwood (Site 006)	4.2	Policy 14	This site is allocated for 15-20 dwellings but it is not demonstrated that access to the site can be achieved.	
Land promoters Highwood (Site 006)	4.2	Policy 14	There is insufficient evidence to demonstrate that the plan's housing target can be delivered in relation to the Heathland Infrastructure Project requirements	The Parish Council has been guided by Natural England on this point, and has indicated that the combination of the planned and proposed HIPS / SANG at Alderholt Surplus Stores, Daggons Road

Respondent/s	§	Para / Policy	Matters raised (summarised)	NPG Response (italics = change to NP)
Land promoters Commercial Freeholds Limited (Site 009)	4.2	Policy 14	The approach is also inconsistent as the other two development sites are accepted as being reliant upon off-site SANG. Furthermore, the site is more than capable of being brought forwards for 50 homes with its own site specific SANG within the scope of its the 3.6ha site area.	(planning application reference 3/11/0558/REM) - within the northern part of the site currently being developed, at High Wood (planning application reference 3/20/1732/FUL), and on Land South of Blackwater Grove (NP Policy 14) should be sufficient to mitigate the extant planning consents
Land promoters Individual (Sites 010 and 011)	4.2	Policy 14	The SANG could be provided on adjoining land to enable the whole of this parcel of land to be development	and site allocations. The potential for alternative SANG provision is not ruled out and may be considered.
Land promoters Commercial Freeholds Limited (Site 009)	4.2	Policy 14	This density of development is unreasonably and unrealistically low and would result in a significantly inefficient use of the land, contrary to the NPPF. Even if only 2ha of the site were to be built upon as is suggested, the delivery of a scheme of 40 dwellinghouses would only result in a density of 20dph, which is more in line with the other proposed allocations. The suggestion that development be limited to the eastern part of the site would prevent open space being integrated through the scheme - it is suggested that flexibility is provided to arrange the dwellinghouses throughout the site and to locate SANG and open space elements in the most appropriate locations where existing landscape features or interest can be best preserved or enhanced. Amended policy wording suggested reflecting the above.	The supporting text makes clear that 20 homes should not be interpreted as an absolute capacity, but if there is capacity to include additional housing (which would exceed the level of development advised as acceptable by Natural England at this time), this could come forward as part of a later phase of development when this Plan is reviewed. It is not expected (or indeed made a policy required) that the 15 – 20 homes should be 'spread' across the full site. The area identified as proposed greenspace (SANG / HIP) has a greater interface with the countryside and its features appear to lend itself more to providing an interesting alternative greenspace. This does not prevent the SANG from extending further eastwards, indeed the area shown measures approximately 1.6ha and therefore this is implied to provide a 2ha site.
Land promoters Highwood (Site 006)	4.2	Site omission	Given the scoring in the AECOM Site Options and Assessment Report and potential issues in relation	The SEA scores for this site (004) in Table 5.1 of that report do not indicate that this site is

Respondent/s	§	Para / Policy	Matters raised (summarised)	NPG Response (italics = change to NP)		
			to the allocated sites, it is difficult to comprehend why Cross Farm was not allocated. Development at Cross Farm (Site 004) scored very positively in the AECOM report and will evidently meet the vision and objectives of the ANP better than other alternatives – not least through delivery of over 50 homes, with policy compliant affordable housing and facilitating delivery of the Alderholt to Fordingbridge Trailway, which no other site can deliver. It is a sustainable option for development and suitable, deliverable and available. We will be preparing additional technical evidence to further support such an allocation ahead of ANP examination and will be more than willing to continue engagement with the parish council and local community on bringing forward a development with all the benefits to the village it would bring	significantly preferable to those chosen (sites 002, 006a and 009). Based simplistically on the numerical 'scores' in Table 5.1 of the SEA, where a low number is more positive, Site 004 scored 20, and sites 002, 006a and 009 scored 8, 11 and 14 respectively. Furthermore, the consultation responses do not indicate that land at Cross Farm was considered a suitable site by local residents. It is similar in some respects to site 009 insofar as it is mainly 'backland' site that would not be suitable for employment but could provide open space, but given its greater degree of flood risk and current use as agricultural land was considered less suitable at this time.		
Land promoters Individual (Sites 010 and 011)	4.2	Site omission	Additional land adjacent to the Paddocks should be included to support any further development and make it sustainable.	Site 011 was assessed a not suitable for development as part of the Dorset SHLAA. This was confirmed through the independent assessment undertaken by AECOM, and its omission supported through the options consultation.		
Dorset Council	5.1	Policy 15	Noted and supported.	Support noted.		
Cranborne Chase National Landscape Partnership	5.1	Policy 15	The Partnership commends the NP group for recognising the importance of the allotments, not just in relation to their obvious function but also the substantial amount of community investment of time and effort.	Support noted.		

Respondent/s	§	Para / Policy	Matters raised (summarised)	NPG Response (italics = change to NP)
Land promoters Dudsbury Homes (Site 007)	5.1	Policy 15	Whilst this policy is laudable in itself, continued low levels of growth in Alderholt have already seen a steady decline in local services. Trying to protect services whilst failing to permit the growth that they need to survive is a policy which will fail and impose unreasonable demands on business owners who are losing trade and custom through static population growth.	There are many factors that influence whether or not a business is successful, and having a larger population is not a guaranteed 'fix'. The existing population of around 3,200 residents is significantly higher than many villages in the Dorset area, and this policy reflects national and local policy.
Dorset Council	5.2	Policy 16	Noted and supported. The following sites are owned by Dorset Council, and the Assets and Property team have been consulted and have no objections: - LGS6 – Tudor Close amenity area - LGS7 – Kestrel Way amenity area - LGS8 – Windsor Way kickabout area - LGS9 – Alderholt School playing field.	Support noted.
Natural England	5.2	Policy 16	Support the allocation of the Important Local Green Spaces.	Support noted.
Landowner	5.2	Policy 16	As the owner of LGS5 I want this space deleted from the plan.	The landowner was consulted and their previous points of objection were considered prior to commencing the Regulation 14 consultation, but the points raised were not deemed to be sufficient to delete the proposed designation. No new points have been put forward by the landowner in response to this consultation.
Land promoters Individual (Sites 010 and 011)	5.2	Policy 16	LGS10 has not been put forward as a potential Local Green Space and still very much forms part of a more strategic approach to the future growth of Alderholt being promoted and considered through	As referenced in para 5.2.4, Appendix 2 includes a more detailed description of each site and their reason for their designation.

Respondent/s	§	Para / Policy	Matters raised (summarised)	NPG Response (italics = change to NP)
			the Local Plan making process. There needs to be a clear rationale and evidence for Local Green Space designation and that it is not being misused to prevent development. No rationale for the proposed Local Green Space designation has been provided. The NPPF test requires a piece of land to be 'demonstrably special to a local community and holds a particular significance e.g. its beauty, historic significance, recreational value, tranquillity or richness of its wildlife' and this has not been evidenced.	Whilst the owner considers that this is an ordinary piece of land that is not particularly valued by the community, this is not a view shared by the respondents to the consultations.
Local resident responses	5.2	Policy 16	Suggest protection of the allotments as a LGS or heritage asset	The allotments were considered for LGS designation, but given that the main reason for safeguarding these was the use (which could be transferred to another site if necessary), their protection was considered better achieved through their inclusion as a local facility under Policy 15.
Local resident responses	5.2	Policy 16	Suggest protection of the Paddock (Site 006a) as a LGS as an attractive green space at the entrance to the village.	The site is proposed for development, and this is supported by the majority of those responding, suggesting that this site is not strongly valued by the community (as a whole).
Local resident responses	5.2	Policy 16	Not sure that the Recreation Ground should be classed as an open space as it is a sports field.	The site meets the criteria for LGS designation, and there are many examples of sports fields being so designated. This does not prevent its continuing use as a sports field, or the erection of ancillary structures to support its continued use provided that these would not reduce its open character or recreational use and ability to host village events that require a large open area. The area immediately adjoining the road, including the

Respondent/s § Para / Policy Matters raised (summarised)		Matters raised (summarised)	NPG Response (italics = change to NP)	
				clubhouse and pavilion, is not part of the LGS designation.
Dorset Council	5.3	Policy 17	Noted and supported.	Support noted.
Cranborne Chase National Landscape Partnership	5.3	Policy 17	There is no information on the prevention of light pollution and the provision of good lighting. Both those elements should be included in a NP that adjoins an International Dark Sky Reserve.	Agreed – dark night skies are a key characteristic of the rural areas of the parish, important in terms of the adjoining National Landscape's status and also in minimising potentially harmful impacts on nocturnal species. Reference the dark nights skies in section 2.4 (including link to https://www.cpre.org.uk/light-pollution-dark-skies-map/) and need to minimise the harmful impacts of street lighting in Policy 2 and supporting text, and more generally in Policy 17.
Cranborne Chase National Landscape Partnership	5.3	Policy 17	The obvious, but easily taken for granted, mature Oak trees along the lanes are shown to provide a special rural character.	Support noted.
Land promoters Individual (Sites 010 and 011)	5.3	Policy 17	As per LGS10 this policy is also flawed in that it refers to a place that doesn't exist.	Disagree for the reasons given in relation to the LGS designation.
Local resident responses	5.3	Policy 17	Suggest addition of view from recreation field looking east towards New Forest	This view was previously considered at the meeting in June 2023 but was not considered to merit inclusion.
Local resident responses	5.3	Policy 17	Suggest addition of views on approach roads to village, particularly along Ringwood Road and around Pressey's Corner	No specific views have been identified, but the policy does seek to protect and where possible reinforce the character provided by the winding hedge lined lanes, and mature oak trees that line the lanes around and approaching the village.
Dorset Council	5.4	Table 2 (page 53), V1	Just to note that this refers to "the iconic block of conifers" – does this contradict Policy 17, which	Policy 17 refers to the hard geometric edges of the conifer plantations, whereas the stand of conifers

Respondent/s	§	Para / Policy	Matters raised (summarised)	NPG Response (italics = change to NP)		
			describes conifer plantations as a detracting feature?	in this location is not a plantation (so photo on Map 14) and may be better referenced as 'stand' than 'block'. Amend description to refer to 'stand'		
Dorset Council	5.4	Policy 18	Noted and supported.	Support noted.		
Natural England	5.4	Policy 18	Some viewpoints are currently dependent on trees which are nearing the end of their lifespan eg V1. It would seem appropriate for the Plan to indicate that some of these locations should be priority locations for tree enhancement/management eg through the oak tree project.	Noted and agreed. Add additional paragraph in supporting text "Where trees are important landmarks within views, their retention and ongoing management is encouraged, and may form part of the Oak Tree Project." Amend project to reference "and in locations where trees are important in local views"		
Cranborne Chase National Landscape Partnership	5.4	Policy 18	The NP group may wish to consider whether there are more than just the identified four important views. It may, for example, be useful to consider special, typical, or iconic views within the Parish and settlement rather than just looking outwards. Such views could include heritage features and locally significant cultural localities.	Noted – this is a matter that would be better researched as part of a future review of this Plan.		
Dorset Council	5.5	Policy 19	Noted and supported. Suggest clarify "Features associated with railway" – should this read former railway?	Support noted and need for clarification agreed. Amend last bullet of Policy 19 to read: "Features associated with the former railway."		
Dorset Council		SEA report	Environmental Assessment Officer comments: the report is thorough and prepared to a high standard, but please note that there will need to be further assessment undertaken at the later stages of the plan preparation process, as per the 'Next Steps' section in para 6.64 onwards. It may be prudent to provide greater explanation of the reasons for selecting/rejecting each of the nine sites	Noted – these comments have been passed to AECOM.		

Respondent/s	§	Para / Policy	Matters raised (summarised)	NPG Response (italics = change to NP)
			considered in the analysis of reasonable alternatives in the final Environmental Report.	
Dorset Council		HRA Report	Environmental Assessment Officer comments: the report is thorough and high quality, as expected from AECOM. However, there are a couple of minor issues which need correcting, including the suggested mitigation for the New Forest recreational pressure issue, which comprises a change in wording to policy 7, doesn't reflect the most recent progress which has been made with developing a SAMM strategy for the New Forest (which isn't public at this stage). The air quality section doesn't have regard to the Dorset Heathlands Interim Air Quality Strategy despite the proximity to the Dorset Heaths.	Noted – these comments have been passed to AECOM.

Appendix 1: Scoping File Note

File Note - Vision and Objectives

Prepared by Jo Witherden BSc(Hons) DipTP DipUD MRTPI

What local residents have previously told us:

2017 Local Plan consultation (460 responses)

Key conclusions from the open text responses:

There were 287 extensive text responses and the greatest issues/priorities were:-

These appear to major on the need to retain the village feel of Alderholt in its rural setting, a requirement for the infrastructure to be improved/provided before any development, especially the road network into and out of the village, and better public transport/bus service. Also, any development should "look nice" – be well designed and generally small scale. There was an emphasis also on the fact that children have to move away at present due to the level of unaffordability and unavailability of property in Alderholt.

Mention was made of the need for there to be adequate parking provision for any development, and that the provision of workplaces in the village would help reduce the level of commuting into and out of the village.

2019 Survey – key findings (420 responses)

What was valued (top 7 priorities):

- Rural setting
- Shops
- Village feel
- Public footpaths
- Recreation ground
- Garage
- Community Spirit

Priorities for improvement (top 7 priorities):

- Bus Service
- Shops / services
- Doctors
- Traffic management / improved roads
- Footpaths
- Schools
- Gym / leisure centre

Most people did their main food shop in either Ringwood, Verwood or Fordingbridge. People went further afield (typically Bournemouth or Salisbury) for more general shopping.

A significant proportion of respondents worked from home, but otherwise work destinations were quite scattered – including Bournemouth, Fordingbridge, Ringwood, Salisbury and Southampton. The vast majority commuted to work by car (as the main driver).

About a third of respondents said that someone in their household had been involved in a road traffic incident in the local area in the last 5 years. Only about a fifth of these accidents were actively reported.

2022 Focus Group session – key findings:

Housing

Main concerns noted were regarding the potential scale of growth, and the impact on the village and its facilities. If additional houses are built this should include social housing that is genuinely affordable to local people. The existing consents should be progressed first – particularly the Surplus Stores site as this is brownfield land.

Transport

Main concerns were the lack of any viable alternatives to the car, and that the highway network is inadequate for major traffic increases and there are problems with speeding traffic. There could be better traffic management (speed and HGV restrictions), and better public transport is needed. The trailway could provide a safe cycling route (but recognising that this is unlikely to operate as an effective alternative to the car)

Leisure and Facilities

The village would benefit from additional facilities – such as a gym or skate park, a youth club and a better network of footways for getting around the village. Concerns regarding capacity in the local schools, access to healthcare and the reliability of the internet / broadband connections

Vision and Objectives Discussion

Vision

By (2034) Alderholt will be...

The vision can cover issues that matter most to local people, what they particularly want to cherish, and what they want to see improved. It can also to cover relationship with outlying areas within and outside of the parish. It benefits from being 'unique' to the area – so that it will resonate with local people.

Objectives

Possible themes:

- Housing needs and opportunities
- Employment needs and opportunities
- Transport and travel (including road safety, public transport, walking and cycling)
- Community Facilities (including education, health, amenities and facilities for all ages)
- Green spaces / environment / biodiversity
- Flooding and drainage
- Character / design
- Village centre / hub / 'high street'
- Climate change (although this is often cross-cutting through all of the themes)

Appendix 2. Display boards and survey used in the Options Consultation

Welcome





You can complete this online (scan in the QR code) or take a survey form (and a pen) and let us have your written feedback on the ideas and options we have identified.

If you have any questions, please do ask one of our volunteers (all local residents) who will try their best to answer.

The information and survey can also be viewed at http://www.alderholtparishcouncil.gov.uk

Our Vision

To ensure that Alderholt remains a village with the essential amenities and facilities that enables residents and visitors to enjoy the beautiful countryside whilst being part of an active and friendly community in a peaceful rural setting.

Our Objectives

Do you broadly agree with the following objectives for our Plan?

- ⇒ Protect and retain the character of the village its uniqueness on the edge of Dorset, its compact form and quiet nature, its links to the former railway, historic buildings and the surrounding countryside.
- ⇒ Reinforce the sense of a village centre/high street.
- ⇒ Protect and strengthen the highly valued amenities and community facilities that provide its residents with a strong sense of connection and community, allowing them and newcomers to be active, develop and thrive.
- ⇒Identify suitable sites for the level of development required to meet the anticipated need for housing, as well as providing opportunities for some local employment, that would be compatible with the nature of our village and limited road access.
- ⇒Ensure there are safe and attractive walking and cycling routes around the village, and support the project to re-use the former railway for recreation and onward connection to Fordingbridge.
- ⇒ Protect the intrinsic beauty and enjoyment of the countryside and approaches to Alderholt
- ⇒ Protect and strengthen the more isolated settlements Cripplestyle, Daggons and Crendell and the wider countryside from inappropriate development ensuring its rural nature and the extensive biodiversity of our parish is enhanced.

Please use this opportunity to comment on the vision and objectives. Have we got it about right? What do you disagree with? What have we missed out that should be included?

Potential Development Sites

Based on a 12 year plan period (2022 - 2034), and working with Dorset Council, we have calculated that we need about 192 new dwellings in total. Deducting the existing housing supply from this total (such as the Surplus Stores site and the Hawthorns site on Ringwood Road), the Neighbourhood Plan would need to make provision for about 50 dwellings in total. Allocating sites that will deliver at least 10 dwellings as part of this supply should ensure that those sites would deliver at least 35% as affordable housing or more as part of the housing mix, and demonstrate that we have a robust Plan.

We have had all of the sites that have been suggested by local landowners independently assessed for their suitability for development (and therefore could be included in our plan), and we would now like your opinion on which of the sites would be the most suitable. These are the purple and yellow (partial) sites shown below

016a: Stroud Firs, North of Station Road

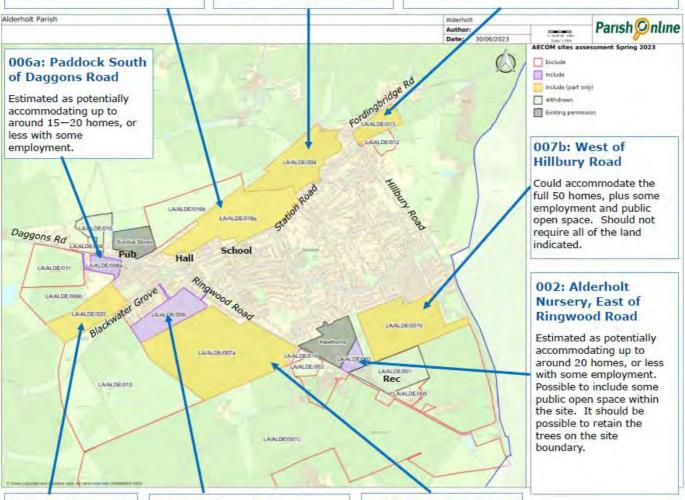
Limited developable area (scrub) just south of railway line. Estimated as potentially accommodating about 20 - 25 homes, and accessible woodland space / SANG. Enables access to trailway. Access options limited - would need further discussion with Highways.

004: Cross Farm, North of Station Road

Potentially able to accommodate about 30 homes, or less with some employment, plus public open space. Areas at risk of surface water flooding would not be built on. Enables access to trailway. Access can be provided from 137 Station Road (owned).

013: Presseys Corner, Fordingbridge Rd

Estimated as potentially accommodating up to around 20 homes, or less with some employment. Central / southern area is higher ground and would be less suitable for development. Possible to include some public open space within the site. Access options limited - would need further discussion with Highways. Could provide pavement inside hedge, possibly with road from Fordingbridge giving access to parking to rear.



020: Land at Blackwater House, Blackwater Grove

Estimated as potentially accommodating about 40 homes. Enables access to trailway. Ponds and mature trees on the site would be retained.

009: Land south of Blackwater Grove

Estimated as potentially accommodating up to about 50 homes, depending on access. Potential to include some public open space within the site. Access from Blackwater Close may be difficult — further discussion with Highways needed. Possible option to link through site 007a. Trees at the SW corner of the site would be retained.

007a: Land south of Ringwood Road

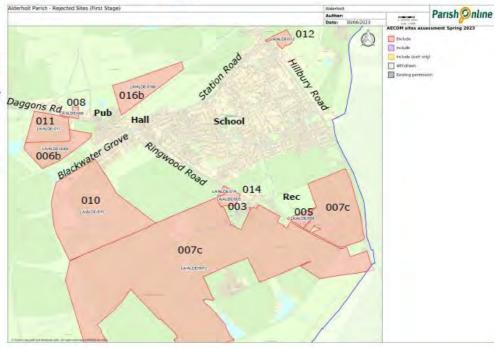
Could accommodate the full 50 homes, plus some employment and public open space. Should not require all of the land indicated. Could provide access to Site 009. Potential to create pavements along the site boundary, retaining mature oaks.

Rejected Development Sites (first stage)

What site options have we already ruled out? Alderholt Parish - Rejected Sites (First Stage)

AECOM have identified that a number of sites are highly unlikely to be suitable for development, for a range of reasons including distance from the village, proximity to sensitive wildlife habitats, difficult access etc...

However if you feel strongly that one or more of these sites should be reconsidered, please let us know now.



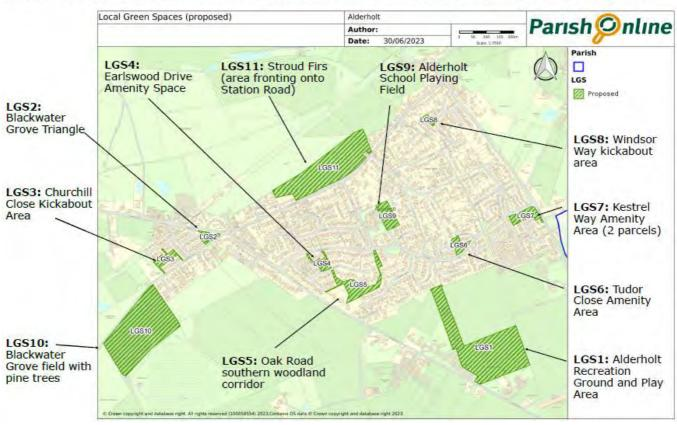
Local Green Spaces

We are considering whether the sites shown below should be designated as Local Green Spaces, which if agreed would mean that no development would be allowed on them that would harm that green space, other than in very special circumstances.

NB: Local Green Spaces are not necessarily public open space, and their designation does not give any additional public rights of access to these areas. If these spaces are to be designated we will also need to consult the landowners to consider what they may have to say about the designation.

Local Green Spaces must be clearly valued by the community and of obvious importance for their recreational, landscape, historic, cultural or wildlife value. They cannot be extensive tracts of countryside, or land which may have planning permission for development or likely to be needed for development in the foreseeable future.

Do you agree that these spaces should be protected? Have we missed any other important green spaces?



Locally Important Views

We have also considered the importance of views around the village - those that are visible from public areas. We need you to tell us whether you think these are particularly important / iconic and should be protected, and whether we have missed any views that should also be included in the plan.

National Planning Policy recognises that planning policies and decisions should recognise the intrinsic character and beauty of the countryside.

However – are there some landscapes that are more valued than others in the area? Identifying much-loved views can help us justify why some areas are particularly valued, over and above the wider countryside.



Have we missed any really important views? Let us know...

Village Character and Design

We are working with a company called AECOM (as part of the Government support package for Neighbourhood Planning) to provide some more detailed design guidance that is right for our area. They have asked a series of questions about what you think of different designs and styles, what you think works well, and would be appropriate for our village where new development is most likely to happen. To guide them on this, they have provided some images and ask that you give us your thoughts on what is good or bad.

We are also asking whether you agree with the following principles for new design, and which is the most and least important:

- ⇒ Retain and strengthen the number of mature trees (particularly oaks) along the roads
- ⇒ Have space between and around homes to allow some greenery / planting
- ⇒ If new sites on the edge of the village are developed, these can use modern, 21st century designs
- ⇒ All new homes should be eco-friendly
- ⇒ Affordability is important in terms of mix of sizes, materials as well as running / home maintenance costs
- ⇒ Pavements should be included in designs, to separate cars from pedestrians
- ⇒ There should be enough off-street parking provision to minimise on-street parking





Thank you

.. for attending our consultation event and helping steer the choices for our Plan.

Please complete the final page of the questionnaire this helps us understand how many people took part,
whether the responses were from an individual or
collectively from a household, and avoid accidental
duplications. There is also the opportunity to enter
the PRIZE DRAW — with prizes gifted to us from
local businesses.





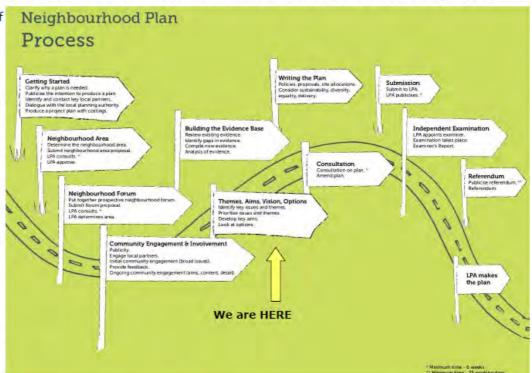
Did your friends and neighbours hear about this consultation?

If they weren't able to come to the event, they can still complete the survey online at http://www.alderholtparishcouncil.gov.uk, or you can send them the link from this QR code. **This consultation closes 31 July.**

Our Next Steps

The following is our best guess at the current time in terms of how the next stages of the Plan will progress.

- ⇒Analyse the results of this consultation (August)
- ⇒Liaise with landowners as necessary to confirm options (August / September)
- ⇒ Draft the Plan (September)
- ⇒Consult on the Plan (November / December)
- ⇒ Finalise Plan, revised as necessary, for submission (March 2024)
- ⇒ Examination and Referendum (Summer / Autumn 2024)



Together we can shape the future for Alderholt...



Alderholt Neighbourhood Plan

Options Consultation - Summer 2023

NB the following is the paper copy used at the event, the online survey also included relevant maps as shown on the display boards.

Vision and Objectives

Do y	you broad	dly ag	ree with th	e VISION	 how many 	thumbs up	would you a	give it?	Please cir	cle
1	2	3	4							

Do you broadly agree with the following objectives? Please tick Yes or No	Yes	No
Protect and retain the character of the village – its uniqueness on the edge of		
Dorset, its compact form and quiet nature, its links to the former railway, historic		
buildings and the surrounding countryside		
Reinforce the sense of a village centre/high street Protect and strengthen the		
highly valued amenities and community facilities that provide its residents with a		
strong sense of connection and community, allowing them and newcomers to be		
active, develop and thrive		
Identify suitable sites for the level of development required to meet the		
anticipated need for housing, as well as providing opportunities for some local		
employment, that would be compatible with the nature of our village and limited		
road access		
Ensure there are safe and attractive walking and cycling routes around the village,		
and support the project to re-use the former railway for recreation and onward		
connection to Fordingbridge		
Protect the intrinsic beauty and enjoyment of the countryside and approaches to		
Alderholt		
Protect and strengthen the more isolated settlements – Cripplestyle, Daggons and		
Crendell and the wider countryside from inappropriate development ensuring its		
rural nature and the extensive biodiversity of our parish is enhanced		

Potential Development Sites

Which site do you think could be suitable for development? Please select up to 3 options as 'most suitable' Otherwise choose suitable, not suitable or don't know.

	Most Suitable	Suitable	Unsuitable	Don't
	(tick up to 3)			know
002: Alderholt Nursery, East of Ringwood				
Rd				
004: Cross Farm, North of Station Road				
006a: Paddock South of Daggons Road				
007a: Land South of Ringwood Road				

	Most Suitable	Suitable	Unsuitable	Don't
	(tick up to 3)			know
007b: West of Hillbury Road				
009: Land at South of Blackwater Grove				
013: Presseys Corner				
016a: Stroud Firs, North of Station Road				
020: Land at Blackwater House, Blackwater				
Grove				
ou can add any comments about the sites he	ere – please inclu	ide the ref	erence numbe	er:

Rejected sites

Do you think any of the sites that were rejected at the first stage should be considered (in	n
preference to those above)? Please circle	

No

Local Green Spaces and Locally Important Views

Which of the following green spaces do you consider to be important?

Please tick one box per row

	Very	Reasonably	Not important	Don't
	important	important	at all	know site
LGS1: Alderholt Recreation Ground / Play				
Area				
LGS2: Blackwater Grove Triangle				
LGS3: Churchill Close Kickabout Area				
LGS4: Earlswood Drive Amenity Space				
LGS5: Oak Road southern woodland				
corridor				
LGS6: Tudor Close Amenity Area				
LGS8: Windsor Way kickabout area				
LGS7: Kestrel Way Amenity Area (2				
parcels)				
LGS9: Alderholt School Playing Field				
LGS10: Blackwater Grove field with pine				
trees				
LGS11: Stroud Firs (frontage / adj Station				
Road)				

Please describe any important green spaces that you think we have missed (and where) here

Which of the follow views do you think are particularly important and should be specifically protected? *Please tick one box per row*

	Important	Not important
V1: Blackwater Lane towards the Common (and pine trees)		
V2: View from Dotty's Bench on Telegraph Hill		
V3: View of Vine Cottage from footpath E34/6 to Wolvercroft		
V4: View from King Barrow		
V5: View along footpath E34/31 to Alderholt Park		

Please describe any important views that you think we have missed here (if at all possible please
say where you are standing when you see the view - either the name of the place or grid reference
- and approximately what direction you are looking). NB views must be from publicly accessible
places, such as the public footpath network.

Design and Local Character

Please indicate which of the housing styles and layouts you think would be appropriate for Alderholt - you can circle as many or as few as you like.

Photo 1	Photo 2	Photo 3	Photo 4	Photo 5	Photo 6	Photo 7

If you can and would like to spend a little more time giving us your feedback on the good and bad aspects of these designs, please also complete the following questions:

Photo 1	Good	Neutral	Bad
Building appearance (materials, colour, detailing, etc.)			
Parking arrangement (street, garage, courtyard, etc.)			
Architectural variety (style, height, rooflines, etc.)			
Open space (greenery, gardens, setback, etc.)			
Relation to context (between buildings, layout, orientation, etc.)			
Accessibility (walking/cycling/disabled-friendly, waste collection etc)			
Any comments about this layout?			

Photo 2	Good	Neutral	Bad
Building appearance (materials, colour, detailing, etc.)			
Parking arrangement (street, garage, courtyard, etc.)			
Architectural variety (style, height, rooflines, etc.)			
Open space (greenery, gardens, setback, etc.)			
Relation to context (between buildings, layout, orientation, etc.)			
Accessibility (walking/cycling/disabled-friendly, waste collection etc)			
Any comments about this layout?		_	

Photo 3	Good	Neutral	Bad
Building appearance (materials, colour, detailing, etc.)			
Parking arrangement (street, garage, courtyard, etc.)			

Architectural variety (style, height, rooflines, etc.)		
Open space (greenery, gardens, setback, etc.)		
Relation to context (between buildings, layout, orientation, etc.)		
Accessibility (walking/cycling/disabled-friendly, waste collection etc)		
Any comments about this layout?		
,		

Good	Neutral	Bad
	Good	Good Neutral

Photo 6	Good	Neutral	Bad
Building appearance (materials, colour, detailing, etc.)			
Parking arrangement (street, garage, courtyard, etc.)			
Architectural variety (style, height, rooflines, etc.)			
Open space (greenery, gardens, setback, etc.)			
Relation to context (between buildings, layout, orientation, etc.)			
Accessibility (walking/cycling/disabled-friendly, waste collection etc)			
Any comments about this layout?			

Photo 7	Good	Neutral	Bad
Building appearance (materials, colour, detailing, etc.)			
Parking arrangement (street, garage, courtyard, etc.)			
Architectural variety (style, height, rooflines, etc.)			
Open space (greenery, gardens, setback, etc.)			
Relation to context (between buildings, layout, orientation, etc.)			
Accessibility (walking/cycling/disabled-friendly, waste collection etc)			
Any comments about this layout?			

The following points have been identified by the Neighbourhood Plan group as features that they think would be important factors in the design of new development. We would like to

check whether you agree. Please tick as many as you agree with.	
☐ Retain and strengthen the number of mature trees (particularly oaks) along the ro☐ Have space between and around homes to allow some greenery / planting ☐ If new sites on the edge of the village are developed, these can use modern, 21st designs	
☐ All new homes should be eco-friendly	
☐ Affordability is important - both in terms of size, materials and running / home macosts	aintenance
☐ Pavements should be included in designs, to separate cars from pedestrians ☐ There should be enough off-street parking provision to minimise on-street parking	g
Which do you consider to be the most and the least important of the following? Ticle either side	k one box
Least	Most
important	important
Rural character	Important
Open spaces, including front and back gardens	
Energy efficient designs including solar panels etc	
Affordable costs – size of homes and cheaper building materials	
Beautiful designs - unique architecture and detailing	
Parking provision	
Pavements / opportunities for walking / cycling around the village	
There are very few buildings in the village that date back more than 100 years. Over the buildings have been demolished and redeveloped - and unless a building is Listed, the planning rules that would prevent demolition. To what extent do you think we should the remaining older buildings and encourage their retention? Please tick one of the boxes. Understand Waste of time Moderately important	ere are no Id identify
☐ Very important	
And finally	
In which part of the parish do you live? Please tick one of the following boxes.	
 □ Alderholt Village - East (between Park Lane and Hillbury Road, north of Birchwood □ Alderholt Village - South (south of Earlswood / Birchwood Drive) □ Alderholt Village - West (between Park Lane and the Churchill Arms) □ Daggons □ Other outlying hamlets / farms (Cripplestyle, Crendell) □ Outside of the parish 	l Drive)
Or you can tell us your postcode:	

there is anything you want to raise now, please do so here.

check how many peo	ame (or names if this is completed on behalf of a family) This is to help ple responded and avoid duplication - your names will not be published. If you a do not want to give this personal information, you can leave this question
•	ould like to enter the prize draw (gifted by local Alderholt businesses) ne and contact details below:
Name:	
Address:	
Email or	
telephone:	
	any personal information (such as name or contact details) we need your Please tick one of the following boxes.
☐ I consent☐ I do not consent	
Thank you for comple	eting this questionnaire. We will be consulting further as we progress, but if

Appendix 3. Display boards and survey used in the Pre-Submission Consultation



. to our consultation event on the draft **Alderholt Neighbourhood Plan**



You will find copies of the draft Plan

here on the tables,

You can complete this online (scan in the QR code above) or take a survey form (and a pen) and let us have your written feedback on the draft Neighbourhood Plan.

If you have any questions, please do ask one of our volunteers (all local residents) who will try their best to answer.

The information and survey can also be viewed at http://www.alderholtparishcouncil.gov.uk

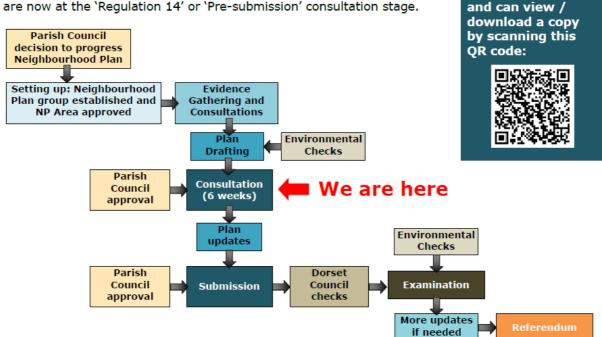
A quick recap...

This document is the first draft of the Neighbourhood Plan for the parish of Alderholt. When finalised, it will have the official status of being part of the "development plan" for the area, used by Dorset Council to determine planning applications, what is built (and what isn't).

The Plan has been prepared by local residents, shaped by feedback from the various consultations, with technical input from a range of planning and other experts. This has been done on behalf of the Parish Council, who are responsible for Neighbourhood Planning.

What happens next?

We are now at the 'Regulation 14' or 'Pre-submission' consultation stage.



The Plan will no doubt change as a result of the feedback we receive from this consultation, before it will be checked by an Independent Examiner. Local residents then get the final say (through a referendum) as to whether the Plan should be used.

Please use this opportunity to comment on the draft Plan.

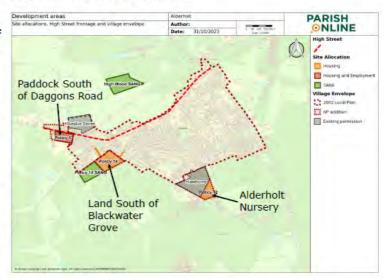
Have we got it about right? What do you disagree with? What have we missed out that should be in the Plan?

A Quick Read...

The main need for development in our area is for housing, but there is already quite a lot of housing planned at the Surplus Stores site and on the Hawthorns Nursery. Dorset Council have agreed our housing target, to find sites for about 50 more homes.

We have identified three sites to include in this Plan. These received a good degree of support in the consultation that ran during the summer, and were felt to best meet the Plan's objectives.

- > Alderholt Nursery, Ringwood Road, for about 20 homes, and would include a pedestrian link to the village that avoids the need to walk along Ringwood Road.
- > Paddock South of Daggons Road, for about 15 homes and some small-scale employment workspace units on the road frontage, and would provide a pedestrian route along the front of the site, and a link to enable access to the Trailway in the future.



> Land South of Blackwater Grove, for about 15 to 20 homes and including a sizeable area (at least 2 hectares) of accessible green space.

To remain a thriving village, we are also supporting the **retention and possible expansion of local services and community facilities**, looking to encourage new facilities along the main thoroughfare in the village (Daggons Road / Station Road) when sites come up for redevelopment, as the village '**High Street'**. We have an aspiration to transform the disused railway into a **recreational trailway**, though this will depend on funding and the agreement of local landowners. We also hope to work with local healthcare providers to **improve access to healthcare services locally**.

A key message that came through all the consultations was how much local people valued the environment and the fact that Alderholt is a village, surrounded by beautiful countryside. So the Plan has policies to **protect important green spaces** and **views** in and around the village, and



policies to protect other landscape, wildlife and historic features, such as the many mature oaks that line the lanes, and the traditional fingerposts and post boxes dotted across the parish.

The **design guidance** reflects the distinctive character of the

different parts of the village, lessons learnt from recent developments, and the changes that may be needed to support

zero-carbon homes, such as solar panels and the use of sustainable, low-carbon building materials. The guidance also highlights the need to ensure that development does not take place in the flood areas or worsen flooding off-site, and looks to improve routes for walking and cycling safely around our village.



Altogether, there are **19 planning policies** together with **3 projects** identified for the Parish Council and others to take forward.

Please use this opportunity to comment on the draft Plan. Have we got it about right? What do you disagree with? What have we missed out that should be in the Plan?

Understanding our Area

The first couple of chapters in our Plan set out a bit of background on how the Plan was prepared, how it "fits" within the planning system, and information about our local area which has helped shape some of our policies and ideas. We hope you find the information helpful, and that it will also help people looking to build here, understand our area better.

The parish population, as recorded in the 2021 Census, is now around 3,200 usual residents.

Modern Alderholt really dates from 1971 when the former Wimborne & Cranborne Rural District Council installed a mains drainage system throughout the village. Old maps show the very early origins of Alderholt village along Fordingbridge Road around Pressey's Corner.

There are **no railway** stations in the area (the railway having been dismantled following the Beeching cuts in the 1960s), and **no regular bus service** (the previously subsidised No.97 service being

withdrawn in December 2023).

The relatively low-lying nature of the area and its proximity to the River Avon means that much of the area is susceptible to groundwater flooding.

Most commuters (58%) travel more than 10km to work, there and back.

Few workers live within 2km of their workplace when compared with the Dorset average.

Much of the land around and including Cranborne Common is nationally, and in places internationally, important for wildlife.

Alderholt parish is mainly rural in character. Much of the countryside within the parish (to the north and east) is designated as an Area of Great Landscape Value.

The main road through the parish is the B3078, which runs east-west connecting the village of Cranborne and the town of Fordingbridge in Hampshire. This road includes sharp bends and pinch-points that make it unsuitable for large volumes of traffic.

The distinctive characteristics of the different areas of Alderholt are described in Chapter 2



Consultations with local residents have highlighted particular concerns:

- The possible scale and unplanned nature of development much more than is needed locally
- The impact that development could have on the character of the village and surrounding countryside, losing its rural nature
- The likely increase in traffic on the local road network (given the dormitory nature of the village), making it less safe for pedestrians and cyclists using local roads.

General Design Guidance

There are 6 policies in the third chapter of the draft Neighbourhood Plan, which deal with the design of new development, as well as extensions and alterations.

These cover:

Policy 1: Settlement pattern, layout and densities PAGE 25

This policy recognises the different road types and patterns in the village. In particular, to retain the feel of our village, buildings should generally be set back from the highway with a front garden depth of at least 6m, unless there are wide green verges already in place.

You will find copies of the draft Plan here on the tables, and can view / download a copy by scanning this QR code:



Policy 2: People-friendly streets and paths PAGE 26

This policy encourages new development to include pedestrian footways and trees or grass verges on either side of the road. It suggests that the width of the road should vary to naturally slow traffic. It also requires developers to consider crossing points, surfacing, lighting and how the routes and spaces link together.

Policy 3: Parking provision PAGE 28

Developers should plan for the average of 1.9 cars per dwelling plus an allowance for visitors / overflow parking. Most parking should be on the building plot, and set behind the building line, so that it doesn't dominate the street. Planting, clearly marked on-street spaces, and where charging points should be placed are also covered.

Policy 4: Respecting local character in the design PAGE 29

This is quite a lengthy policy, and includes guidance on the building form, design and colour palette, to try to make sure that new buildings enrich and complement the character of our area.

Privata front geriden Description fr

Policy 5: Environmental performance and sustainability PAGE 31

This policy covers the eco-credentials of building materials, solar energy / heating, heat pumps, rainwater harvesting and wildlife features within buildings (bird bricks / boxes, bee bricks).

Policy 6: Landscaping PAGE 32

And finally in this section there is a policy on landscaping, in particular focusing on the need to include street trees, hedgerows and shrubs, where possible linked to create wildlife corridors, and keeping areas of hard surfacing to a minimum.





Future Development Areas

There are 8 policies in the fourth chapter of the draft Neighbourhood Plan, dealing with what type, how much and where development should happen.

Policy 7: Meeting Local Needs - Housing PAGE 37

This policy sets out how our housing target will be met through the proposed allocations and infill, and that there is no need to release further greenfield sites. It also talks about housing mix — affordable homes for rent and sale (particularly for first time buyers), and mainly 2—3 bedroom open market homes.

Policy 8: The Village High Street PAGE 41

This policy encourages more active 'High Street' uses along Daggons Road / Station Road and at the junction with Ringwood Road, when sites are redeveloped.

Policy 9: The Trailway PAGE 40

This is the policy that supports the provision of a recreational trailway along the old track. Where this is not practicable, then the trailway should be closely aligned. There is also a project to try and make progress on this.



You will find copies of the draft Plan

here on the tables,

and can view / download a copy

QR code:

by scanning this

Policy 10: Meeting Local Needs - Employment PAGE 43

This talks about the opportunities for new employment through Policies 8 and 13, and also potentially elsewhere within or adjoining the village if they would be appropriate to its rural character (there are several criteria about size, scale, traffic etc to guide this).

Policy 11: Revised Village Envelope PAGE 44

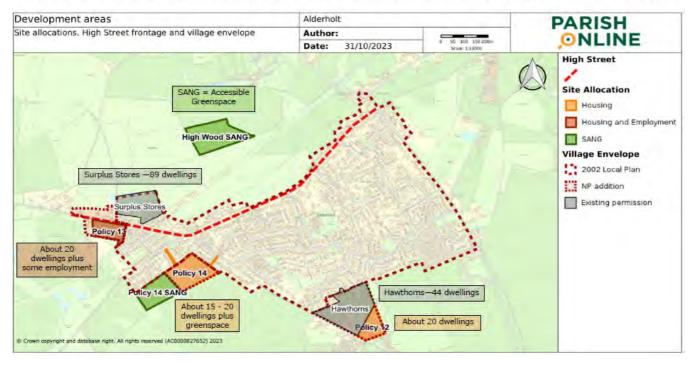
This simply updates the village envelope in line with where development is proposed.

Policy 12: Alderholt Nursery, East of Ringwood Road PAGE 45

Policy 13: Paddock South of Daggons Road PAGE 46

Policy 14: Land South of Blackwater Grove PAGE 48

These are the site allocations. They set out in detail the amount of development, and matters that would need to be addressed through a planning application, such as trees, access links, drainage...



Safeguarded Areas and Facilities

There are 5 policies in the fifth and final chapter of the draft Neighbourhood Plan, dealing with buildings and other features that are particularly important and should be retained.

Policy 15: Safeguarding Local Facilities PAGE 50

Seeks to protect our local facilities, some of which can be vulnerable to closure. The policy tries to ensure that options to retain local services are fully explored before any facilities are lost and the building re-purposed / redeveloped for another use.

PROJECT There is a project to try to improve access to healthcare services locally.

Policy 16: Important Local Green Spaces PAGE 52

Lists 12 spaces around the village that, with your help, we have identified as important to retain. This includes our play areas, the planned green spaces as part of the 1970s development phase, and wooded / natural areas within and close to the village that are much valued.

Policy 17: Key Landscape Features PAGE 53

Lists the main rural features that are particularly important, including the many mature oak trees that line the lanes around and approaching the village.

PROJECT There is a project to get all of the important trees protected through a TPO (Tree Preservation Order) and encourage more tree planting.

Policy 18: Important Views PAGE 55

Four 'stand out' views have been identified that should also be protected from incongruous development. From Blackwater Lane, Telegraph Hill, King Barrow and towards Alderholt Park.

Policy 19: Non-designated Heritage Assets around Alderholt PAGE 56

Recognising some of the local, unlisted features that are nonetheless important to us and should be retained:

- Buildings of local cultural importance, such as the Old School House and Alderholt Park;
- Buildings where the use of cob or local brick are evident;
- Traditional fingerposts;
- Traditional post boxes;
- Features associated with the brick-making industry, including the many pottery kilns;
- Features associated with (now disused) railway.

Please use this opportunity to comment on the draft Plan.

You will find copies of the draft Plan here on the tables, and can view / download a copy by scanning this QR code:











ALDERHOLT NEIGHBOURHOOD PLAN Pre-submission consultation December 2023 / January 2024

This form is to help you respond to the pre-submission consultation. You can choose to comment on any or all of the policies, and there is a section at the end for general comments.

We are happy to hear from anyone who lives, works or has an interest in the area and either wants to let us know if they think the plan is fine, or if not what changes they would like to see and why. Please make sure you return this form by **19 January 2024**. You can:

- > Complete and submit the form online (https://www.surveymonkey.co.uk/r/ANP-Reg14)
- > Email your comments to clerk@alderholtparishcouncil.gov.uk
- > Complete a paper form and post or deliver it to the Parish Office , 1 Station Road, Alderholt, SP6 3RB

Copies of the draft Neighbourhood Plan and supporting documents can be viewed at the Parish Office (open Mondays, 09:30-13:00), and online at the Parish Council website www.alderholtparishcouncil.gov.uk. There are also drop-in events planned for the Village Hall Monday 4th December 6.30pm – 9.00pm and Saturday 13th January 10.00am – 12.30pm. If you need help completing the form, please speak to the Parish Clerk on 01425 657587.

About you - your details

Yo	ur interest in the Neighbourhood Plan
	I live in Alderholt Parish.
C	I am responding for a business or other organisation that operates in Alderholt parish (please specify below)
	I don't live here, but I do work in Alderholt parish
	None of the above - but I have an interest in the plan area
Bu	siness / organisation (if applicable)
who re We wi permis of fina	e note: we are asking for your name and contact details to help us have a clear audit trail of esponded on what issues, and so that we can contact you for further clarification if necessary. If not publish your email or address. If you are responding as an individual, we do need ssion under data protection laws to hold any identifying personal information for the purposes dising this Neighbourhood Development Plan - so if you do not give your permission please your details (below) blank.
Your	name and contact details:
Name	
Email	
Addre	ess:

Your thoughts on the Neighbourhood Plan policies

The first 6 policies deal with general matters on design - please let us know whether you agree with them.

You can expand on any comments by using the space at the very end if you need

Neither / Agree Disagree not sure Policy 1. Settlement pattern, layout and densities If you want the policy altered or deleted, please explain what change you want and why Policy 2. People-friendly streets and paths If you want the policy altered or deleted, please explain what change you want and why Policy 3. Parking Provision If you want the policy altered or deleted, please explain what change you want and why Policy 4. Respecting local character in the design If you want the policy altered or deleted, please explain what change you want and why Policy 5. Environmental performance and sustainability If you want the policy altered or deleted, please explain what change you want and why Policy 6. Landscaping If you want the policy altered or deleted, please explain what change you want and why

to.

Questions 7 - 11 focus on what development can happen and where

	Agree	Disagree	Neither ,
Policy 7. Meeting Local Needs - Housing	0	0	0
If you want the policy altered or deleted, please explain w	hat change yo	ou want ar	nd why
Policy 8. The Village "High Street"	0	0	0
If you want the policy altered or deleted, please explain w	hat change yo	ou want ar	nd why
Policy 9. The Trailway	0	0	0
If you want the policy altered or deleted, please explain w	hat change yo	ou want ar	nd why
Policy 10. Meeting Local Needs - Employment	0	0	0
If you want the policy altered or deleted, please explain w	hat change yo	ou want ar	nd why
Policy 11. Revised Village Envelope	0	0	0
uestions 12 - 14 are the main site allocations propo lease note that any development on these sites wo pplication, but would be guided by the policy for the	uld still requ	ire a plai	_
lease note that any development on these sites woo pplication, but would be guided by the policy for the olicies on design).	uld still requ	ire a plai	genera Neither
lease note that any development on these sites wor pplication, but would be guided by the policy for the	Agree	ire a plai he other Disagree	Neither not sure
lease note that any development on these sites woo pplication, but would be guided by the policy for the olicies on design). Policy 12. Alderholt Nursery, East of Ringwood Road	Agree	ire a plai he other Disagree	Neither not sure
lease note that any development on these sites word pplication, but would be guided by the policy for the colicies on design). Policy 12. Alderholt Nursery, East of Ringwood Road If you want the policy altered or deleted, please explain w	Agree hat change yo	Disagree Ou want ar	Neither not sure
lease note that any development on these sites worth polication, but would be guided by the policy for the policies on design). Policy 12. Alderholt Nursery, East of Ringwood Road If you want the policy altered or deleted, please explain work and policy 13. Paddock South of Daggons Road	Agree hat change yo	Disagree Ou want ar	Neither not sure

The final 14 policies deal with safeguarding valued features and facilities...

	A	gree	Disagree	Neither /
Policy 15. Safeguarding Local Facilities		0	0	0
If you want the policy altered or deleted, please explain wi	hat char	ige yo	u want a	nd why
Policy 16. Important Local Green Spaces		0	0	0
If you want the policy altered or deleted, please explain w	hat char	ige yo	u want a	nd why
Policy 17. Key Landscape Features		0	0	0
If you want the policy altered or deleted, please explain wi	hat chan	ige yo	u want a	nd why
Policy 18. Important Views		0	0	
If you want the policy altered or deleted, please explain wi	hat chan	ige yo	u want a	nd why
Policy 19. Non-designated Heritage Assets around Alderhol	t	0	0	0
If you want the policy altered or deleted, please explain wi	hat char	ige yo	u want a	nd why
our thoughts on the Neighbourhood Plan pr	ojects			
The Plan includes three Projects, which set out some and will be taken forward by the Parish Council durin	g the P	lan's	lifetime	
an you indicate whether you think the projects are a				
	Agree	Disa	N agree	either / not sure
	Agree	Disa (
	Agree	Disa (_

And finally...

ne plan at the referendum as drafted ne plan as drafted, but would like some minor changes ort the plan as drafted, it needs major changes ents on the draft Strategic Environmental and Habitats onts, you can comment here:
ents on the draft Strategic Environmental and Habitats
ents on the draft Strategic Environmental and Habitats
pelow to add to or make any other comments about the f you so wish:

Ref: GL/

Appeal Ref: APP/D1265/W/23/3336518

Correspondence between the Appellant and APC from first to last in date order

220712 Dudsbury Homes update re meeting

IM

James Mallinson < J.Mallinson@devcomms.co.uk>

To:

Alderholt Parish Council

Thank you for the update Lee, that is most helpful.

Tue 12/07/2022 18:45

That also seems sensible regarding meeting in person and at those times.

Thank you James



James Mallinson | Director 01296 678 320 | 07584 680 787

J.Mallinson@devcomms.co.uk | www.devcomms.co.uk



DevComms

www.devcomms.co.uk

Homecounties Office: Chestnut Barns, Moreton, Oxfordshire, OX9 2HU | T: 01296 678 320 | E: info@devcomms.co.uk South West Office: DevComms, Origin Workspace, 40 Berkeley Square, Bristol, BS8 1HP | T: 0117 2441 977 | E: info@devcomms.co.uk Registered No 10620906 England. Registered Office: Chestnut Barns, Moreton, Oxfordshire, OX9 2HU

This message (and any associated attachments) may contain privileged or confidential information. If you are not an intended recipient you should not disseminate, distribute or copy this e-mail. Please notify the sender immediately by e-mail if you believe you may have received this e-mail by mistake and delete this e-mail from your system. E-mail transmission cannot be guaranteed to be secure or error-free as information could be intercepted, corrupted, lost, destroyed, arrive late or incomplete, or contain viruses. The sender therefore does not accept liability for any errors or omissions in the contents of this message, which arise as a result of e-mail transmission. If verification is required, please request a hard-copy version. Messages sent to or from us may be monitored. Any views or opinions presented are solely those of the author and do not necessarily represent those of the company.

From: Alderholt Parish Council <clerk@alderholtparishcouncil.gov.uk>

Sent: 12 July 2022 10:45

To: James Mallinson < J.Mallinson@devcomms.co.uk > **Subject:** FW: Alderholt Meadows - Briefing note

Hi James

Just to let you know that Members resolved to meet with Dudsbury Homes to informally discuss the vision for Alderholt Meadows.

They also agreed to meet with Dorset Council Officers, prior to meeting with yourselves. As soon as I can sort out a date/time with Dorset Council I'll be in touch again, so we can sort out a date/time. Can I confirm that it'll be a face to face meeting with you, early evening (say 6.00pm/7.00pm)?

Hear from you soon.

Regards

Lee.

Ms Lee Ellis Parish Clerk and Responsible Financial Officer Alderholt Parish Council

Tel: 01425 657587

From: Alderholt Parish Council Sent: 11 July 2022 13:58

To: James Mallinson < J.Mallinson@devcomms.co.uk > Subject: RE: Alderholt Meadows - Briefing note

Hello James

Hope that you're well?

Thank you for the attached. I'll also print off paper copies for this evenings meeting, in case Members haven't seen the email.

I've added your request for a meeting to this evenings agenda. I'll let you know the outcome/decision tomorrow.

Regards

Lee

Ms Lee Ellis Parish Clerk and Responsible Financial Officer Alderholt Parish Council

Tel: 01425 657587

From: James Mallinson < J. Mallinson@devcomms.co.uk>

Sent: 11 July 2022 13:00

To: Alderholt Parish Council <<u>clerk@alderholtparishcouncil.gov.uk</u>>

Cc: Councillor Adrian Hibberd < Councillor AHibberd@alderholtparishcouncil.gov.uk >; Councillor Antonia Butler

< CouncillorAButler@alderholtparishcouncil.gov.uk >; Councillor Steve Butler < CouncillorSButler@alderholtparishcouncil.gov.uk >; Councillor Stuart Greenland < CouncillorSGreenland@alderholtparishcouncil.gov.uk >; Councillor Gina Logan

- < Councillor GLogan@alderholtparishcouncil.gov.uk >; Councillor Kate Mason
- < Councillor KMason@alderholtparishcouncil.gov.uk >; Councillor Russel Stone
- <councillorrstone@alderholtparishcouncil.gov.uk>; Councillor David Tooke
- <CouncillorDTooke@alderholtparishcouncil.gov.uk>; Leah Tompkins <1.tompkins@devcomms.co.uk>

Subject: Alderholt Meadows - Briefing note

Dear Lee,

We understand that at tonight's Parish Council meeting the proposals recently presented for Alderholt Meadows will likely be discussed.

We therefore wanted to provide you, and all members of the Parish Council, with a short briefing note that seeks to answer some of the questions brought up during our public engagement.

I hope that this is helpful ahead of tonight's meeting. As we have discussed previously, we would be very happy to attend a private meeting with members of the Parish Council to present and discuss the proposals for Alderholt Meadows.

Thank you James



J.Mallinson@devcomms.co.uk | www.devcomms.co.uk

Alderholt Meadows

NI

Nigel Jacobs <nj@intel-land.com>

To:

Alderholt Parish Council

Mon 03/10/2022 12:06

Dear Lee

I would just like to thank you and the Parish Councillors for enabling and meeting with Mark Hewett, James Mallinson and myself last Wednesday evening in respect of the proposal for Alderholt Meadows. Dudsbury Homes were extremely grateful for the opportunity to sit down and talk through their proposals with the Councillors.


One of the outcomes of the meeting was that it would be helpful to maintain a regular dialogue and, on this basis, it would be good to meet again later this month to discuss further progress on the proposals and also for councillors to ask further questions having had time to reflect on the discussion last week.

Could I suggest arranging something for either the week commencing 17 October or w/c 31 October, the week in between is half term and therefore might be more difficult. Tuesday's work well for us.

Kind regards

Nigel Jacobs BA (Hons) MRTPI Operations Director

Please note that I am currently contactable by email or mobile phone.





+44 (0)7927129343 +44 (0)1202570471 nj@intel-land.com intel-land.com







All material on these pages, including without limitation text, logos, icons, photographs and all other artwork, is copyright material of Intelligent Land, unless otherwise stated. Use may be made of these pages for non-commercial purposes without permission from the copyright holder. Commercial use of this material may only be made with the express, prior, written permission of Intelligent Land. Please note any advice contained or attached to this report is informal and given purely as guidance unless otherwise explicitly stated. Our views on value are not intended as a formal valuation and should not be relied upon as such. They are given in the course of our advisory role. No liability is given to any third party and the figures suggested are in accordance with Professional Standards PS1 and PS2 of the RICS Valuation – Professional Standards, effective from 6th January 2014. Any advice attached is not a formal ("Red Book") valuation, and neither Intelligent Land nor the author can accept any responsibility to any third party who may seek to rely upon it, as whole or any part as such.

Intelligent Land Ltd Registered in England and Wales Company Registration Number: 07359015. VAT Registration Number: GB 998 8315 43

230111 Alderholt Meadows - Parish Council queries and feedback

IM

James Mallinson < J.Mallinson@devcomms.co.uk>

To:

Alderholt Parish Council;

Councillor Adrian Hibberd Cc:Kiran Nijhar <k.nijhar@devcomms.co.uk>

Wed 11/01/2023 11:52

Good afternoon Lee and Councillor Hibberd.

I hope you're both well and had a enjoyable break over the festive period.

I am getting in touch further to our meeting on 27 September 22 to check if there were any further queries from members of the Parish Council, or if there was any further feedback that we could take on board as matters progress in relation to the Alderholt Meadows proposals.

Dudsbury Homes would welcome any such feedback and would be very happy to answer any additional queries. If it would be helpful for us to come to meet with members again in the coming weeks, we would also be very willing to do so.

I hope you're well and please do not hesitate to contact with me – my mobile number is below!

Kind regards James



230119 Alderholt Meadows - Parish Council queries and feedback

IM

James Mallinson < J.Mallinson@devcomms.co.uk>

To:

Alderholt Parish Council Cc:Kiran Nijhar <k.nijhar@devcomms.co.uk>;

Councillor Adrian Hibberd; Nigel Jacobs - Intelligent Land <nj@intel-land.com>

Thu 19/01/2023 12:25

Hi Lee,

Thank you for the below and understood.

We will continue to proactively keep you and members updated as matters progress, and the offer of a meeting is a standing one, so if the position changes we are very happy to come and see you whenever convenient.

Thank you James



James Mallinson | Director 01296 678 320 | 07584 680 787

J.Mallinson@devcomms.co.uk | www.devcomms.co.uk

From: Alderholt Parish Council <clerk@alderholtparishcouncil.gov.uk>

Sent: 18 January 2023 16:17

To: James Mallinson < J.Mallinson@devcomms.co.uk>

Cc: Kiran Nijhar <k.nijhar@devcomms.co.uk>; Councillor Adrian Hibberd

<CouncillorAHibberd@alderholtparishcouncil.gov.uk>

Subject: [EXTERNAL]RE: Alderholt Meadows - Parish Council queries and feedback

Hello James

Thank you for the email below.

I added your request to the meeting of Alderholt Parish Council, which was held on Monday 16th January 2023. Members agreed that at present there was no further feedback from the Parish Council or queries regarding Alderholt Meadows. However, Members have noted your invitation and would instruct me to contact you if the situation changed.

Regards

Lee

Ms Lee Ellis Parish Clerk and Responsible Financial Officer Alderholt Parish Council Tel: 01425 657587

From: James Mallinson < J.Mallinson@devcomms.co.uk>

Sent: 11 January 2023 11:52

To: Alderholt Parish Council <clerk@alderholtparishcouncil.gov.uk>; Councillor Adrian Hibberd

<CouncillorAHibberd@alderholtparishcouncil.gov.uk>

Cc: Kiran Nijhar < k.nijhar@devcomms.co.uk>

Subject: Alderholt Meadows - Parish Council queries and feedback

Good afternoon Lee and Councillor Hibberd,

I hope you're both well and had a enjoyable break over the festive period.

I am getting in touch further to our meeting on 27 September 22 to check if there were any further queries from members of the Parish Council, or if there was any further feedback that we could take on board as matters progress in relation to the Alderholt Meadows proposals.

Dudsbury Homes would welcome any such feedback and would be very happy to answer any additional queries. If it would be helpful for us to come to meet with members again in the coming weeks, we would also be very willing to do so.

I hope you're well and please do not hesitate to contact with me - my mobile number is below!

Kind regards James



01296 678 320 | 07584 680 787

<u>J.Mallinson@devcomms.co.uk</u> | <u>www.devcomms.co.uk</u>

DevComms

www.devcomms.co.uk

Homecounties Office: Chestnut Barns, Moreton, Oxfordshire, OX9 2HU | T: 01296 678 320 | E: info@devcomms.co.uk London Office: DevComms, WeWork, 8 Devonshire Square, EC2M 4PL | E: info@devcomms.co.uk

Registered No 10620906 England. Registered Office: Chestnut Barns, Moreton, Oxfordshire, OX9 2HU

This message (and any associated attachments) may contain privileged or confidential information. If you are not an intended recipient you should not disseminate, distribute or copy this e-mail. Please notify the sender immediately by e-mail if you believe you may have received this e-mail by mistake and delete this e-mail from your system. E-mail transmission cannot be guaranteed to be secure or error-free as information could be intercepted, corrupted, lost, destroyed, arrive late or incomplete, or contain viruses. The sender therefore does not accept liability for any errors or omissions in the contents of this message, which arise as a result of e-mail transmission. If verification is required, please request a hard-copy version. Messages sent to or from us may be monitored. Any views or opinions presented are solely those of the author and do not necessarily represent those of the company.

CAUTION: This email originated outside of DevComms. Do not click on links, or open attachments unless you have verified the sender and know the content is safe. If in doubt, please contact Business Support.

APPLICATION No: P/OUT/2023/01166

Address; Land to The South of Ringwood Road, Alderholt

Councillor Name; Gina Logan

Brief summary of application location, type, proposal

Mixed use development of up to 1,700 dwellings including affordable housing and care provision; 10,000sqm of employment space in the form of a business park; village centre with associated retail, commercial, community and health facilities; open space including the provision of suitable alternative natural greenspace (SANG); biodiversity enhancements; solar array, and new roads, access arrangements and associated infrastructure (Outline Application with all matters reserved apart from access off Hillbury Road)

Date of site visit (if considered necessary) and any comments - Not necessary

Comments on website (DC website should be checked for updates from Statutory consultees and public comments up to the date of the planning meeting)

Numerous comments on the website. The Parish office has also received comments and many wide-ranging comments were garnered at a public meeting held on 11th April 2023.

Discuss with Case Officer (if considered necessary) Not necessary

Relevant Planning Policies (Refer to The Local Plan www.dorsetforyou.com/planning)

Local Plan Policy A1, DES11, Core Strategy Objective 6, Core Strategy Policies HE2, KS2, ME1, ME2, ME7 and the following NPPF clauses 8, 9, 11, 85, 111.

Any other considerations

East Dorset Core Strategy and Local Plan Policies

- The site is outside the village envelope and Policy A1 is still the primary policy to be referred to regarding Alderholt, so any development on this large site would be contrary to this, and we refute the statement at 5.5 in the Planning Statement.
- The siting of up to 1700 dwellings on the very edge of the village would be out of keeping as it represents a more than doubling of the existing village. At the 2011 Census 2.28 people resided in each dwelling thus 1700 x 2.28 = 3,876 additional residents (more than 120% population increase), resulting in a separate entity "Aderholt Meadows" abutting the existing settlement. The size of this potential development far exceeds any "allowed scale" envisaged under policy KS2.
- The existing residential properties along Hillbury Road and Ringwood Road are generally well spaced as the street scene flows from the village to the rural environment, and this development with densities of 32 and 33dph would result in harm to the open character of the countryside and is therefore contrary to Policy HE2 of the Core Strategy and policy DES11 of the Local Plan.
- No excuse for greenfield development as LA is in the process of producing a Dorset wide Local Plan which at
 the first consultation had no allocated sites for development in Alderholt. There's an adequate housing land
 supply elsewhere in the county so there is no requirement for such a development in the countryside outside
 defined village envelopes.
- The East Dorset Five-year Housing Land Supply April 2021 document produced by Dorset Council has detailed enough housing stock without increasing development outside the village envelope in Alderholt. For the period 2021 to 2026 the East Dorset area can demonstrate a supply of deliverable sites equivalent to 5.20 years. The

2021 Housing Delivery Test shows 94% for the East Dorset area. These currently meet the requirements of NPPF11 d) and it could be argued that the adverse impacts of such a development would definitely outweigh any benefits.

Christchurch & East Dorset Local Plan – Part 1 Core Strategy adopted April 2014

- The application is contrary to Objective 6 which states that:
 Development will be located in the most accessible locations, focused on prime transport corridors and town centres. New development will be located either close to existing facilities, or where good transport links exist to such facilities.
- Although Alderholt may be relatively close to Fordingbridge, Hampshire (2.5 miles) good transport links don't
 exist. Public transport is limited to one regulated service, the 97 bus which has a very limited service, and
 some bookable PlusBus services. There's a lack of safe walking and cycle routes to Fordingbridge.

Planning Statement (PS)

The following observations are made: -

- 2.10 & 5.7 Alderholt was considered for development in the East Dorset Local Plan review of 2019, the Parish Council strongly rejected the proposal, and following the 2 options suggested in the Dorset Council Draft Local Plan consultation in 2021 a full range of comments & objections were put forward. The PS at 5.7 has failed to examine and consider these.
- 4.48 and 5.59 5.69 Mineral extraction of sand and gravel to be used for construction on site. No mention or reference is made of the 2019 updated Dorset Minerals & Waste Plan, where this site is not allocated. What are the implications on both hydrology most importantly, and topography of the area not only during extraction but also when filling the voids? This is likely to be contrary to policy ME7 of the Core Strategy. Planning permission must be secured before any granting of this outline permission, the hybrid situation at Crossways should not be deemed a precedent for this development site. There was no prior extraction of minerals at the Wimborne development sites.
- 5.10 5.13 Refer to housing and affordable housing and your attention is drawn to the appended Alderholt Neighbourhood Plan Housing Target Paper 9 March 2023.
- 5.46 There is a total lack of detail regarding foul water strategy.
- 5.70 The requirement for Service Charges renders this development more leasehold than freehold, and is contrary to Government thinking. Clarification is also sought regarding the ownership of the open spaces ie SANGS etc.

Sustainability

The proposed development does not meet the roles of NPPF8 and is unsustainable as the infrastructure of the village is poor, and such a large development on the edge of Alderholt, would not be able to support the range of facilities mentioned at para 4.2 of the Transport Assessment (TA) and page 53 of the Design & Access Statement (DAS).

For example, we would only get a doctor's surgery when the population exceeds 20,000. Large scale expansion would add intolerable pressure on both the Fordingbridge and Cranborne surgeries. Both have difficulty in getting Doctors and Fordingbridge, in particular, is concerned whether they can meet the planned growth in Fordingbridge without adding extra pressure with development in Alderholt.

It should be noted that the provision of an additional pub, café, and supermarket would be in direct competition with the existing Alderholt facilities thereby jeopardising the continuance and success of these.

The high densities proposed 6.1 & 6.2 of the DAS i.e., 30 to 33 dph are generally much higher than that for Alderholt and that coupled with a lack of public transport will lock in much more travel by car making the development far from sustainable.

With reference to the Design & Access Statement (DAS) and Transport Assessment (TA) the following comments are made: -

Education The DAS on page 50 assumes that there will be adequate provision at Burgate School in Fordingbridge (the nearest) for secondary age children. At present children from Alderholt are bused not only to Burgate but also Wimborne and Cranborne. With high levels of development occurring at Wimborne and in Hampshire at both Fordingbridge and Ringwood, it is highly likely that these Hampshire schools will preclude Alderholt pupils, whilst the Wimborne school is also anticipated to be oversubscribed due to continuing development in Verwood. No provision is made in the application regarding this situation.

Employment Although land is set aside for employment 1.6Ha (only 1Ha building provision) page 57 of the DAS, there is no certainty that businesses will be attracted to the area as it is rural in nature, with a very poor local road network of B, C and D class rural lanes, no easy access to the A338 and A31 and no railway links. This will therefore necessitate more daily traffic flow out of the village and then back again.

It is unlikely that the development will lead to increased employment in Alderholt; increased development does not necessarily lead to increased infrastructure; 35 years ago, Alderholt had a wide range of facilities including large surplus store, public house, post office, petrol station, 2 part time doctors' surgeries, a vet, restaurant, 4 independent village shops plus hairdresser shop, butcher shop, estate agent shop, volunteer car service and much more. Housing has increased in Alderholt but these facilities have reduced, we now only have the local pub, a Co-op store with post office facilities, a small second-hand baby shop, garage, vet and garden centre.

Para 3.57 of the TA states "Therefore, at present the majority of everyday needs are met by car travel to neighbouring settlements". These needs are in fact employment, education, medical etc, with the car being essential.

The TA and DAS suggest that a regulated bus service is achievable, but at para 4.38 of the DAS they confirm that additional funding will be required to sustain the service – where is such money likely to come from? This service may be suitable for bussing children into school, but for employment purposes further afield, Bournemouth, Southampton, Basingstoke etc the only practical method of travel is by car. This is borne out by the 2021 Nomis statistics, where Alderholt (60%) has significantly higher use than Dorset (55%), the South West (48%) and England (44%). The 2011 Census shows Alderholt with 1.3 workers per household of which 80.4% commute, with 60% of them travelling over 20Km to work.

Para 6.11 of the TP confirms that "of the external journeys, the majority will be undertaken by car" and then goes on to assume "in practice the number of bus users is likely to increase at the expense of car driver trips." These two statements appear to be incompatible and juxtaposed.

The 2011 Census data shows that for Alderholt nearly two in three households (63%) had 2 or more cars (compared to the Dorset average of 41% and twice the England average of 32%). Very few Alderholt residents less than 6% did not have a car or van. If these percentages are carried across to the proposed development of 1700 residences, then the number of additional vehicles will be well in excess of 2,652, all of which will be using the road network, which is already under pressure.

Traffic Assessment (TA), Travel Plan (TP) and Planning Statement (PS) documents

The increased traffic movements raised by such a development are incompatible with NPPF85 as this development is certainly not sensitive to its surroundings and will have an adverse unacceptable impact on local roads.

With reference to NPPF111, this development should be refused on grounds of highway safety and as the residual cumulative impacts on the road network would be severe. This is borne out by the following: -

- 1700 residences assuming 1.3 workers per dwelling of which 80.4% commute to work will result in 1,777
 journeys generated at peak am and pm times in relation to employment. This additional volume of traffic when
 added to other domestic travel (shopping, taking children to school, attending appointments) and the everincreasing home delivery traffic, cannot be accommodated on the existing local rural road network.
- The documentation supplied makes no mention of any road improvements to the network, which to the north east, via B3078 to Fordingbridge, to the north via Sandleheath Road and the south via Harbridge Drove are all under the control of Hampshire County Council.

The following information has been obtained from Dorset Council Highways: Correspondence from Dorset Council Highways Section: Noted that funding will be limited, hence that no
 provision for major Road links is currently under consideration with any provisional finance for the future.
 Information issued (Ref: Dorset Highways Transport Policy Manager). Hampshire Council likewise have no
 plans for any future improvement scheme to the B3078.

Route 1. B3078 north east to Fordingbridge

Route 2. B3078 and Batterley Drove to Verwood.

Route 3. Harbridge Drove to Ringwood.

Route 4. Sandleheath Road north wards to access Salisbury via Rockbourne.

Route 5. B3078 west to Cranborne and beyond – Wimborne, Blandford and Shaftesbury

Route 1. B3078: This road is of a rural nature, narrow with many places reduced to single width only. Two difficult 90-degree bends exist within Alderholt, along with dangerous narrows throughout the route towards Fordingbridge. There are numerous extreme restrictions due to the historic Town's listed buildings. Paras 3.11 & 3.12 of the TA point this out. Para 5.18 of the PS suggests a priority working arrangement on this route, but again this is under the remit of Hampshire County Council. No mention is made of the capacity of Fordingbridge bridge with regard to it being able to cope with not only the increased volume of traffic but also the weight. Fordingbridge is already under stress due to the development currently being undertaken in the town.

Route 5. The B3078 route to Cranborne likewise has many narrow road widths, acute bends, single vehicle passage type streets with much negotiating around numerous parked vehicles at any time of the day or night (Castle Street). The TA and TP documents at 3.13 & 3.14 make no mention of these movement restrictions along Castle Street in Cranborne. The TA at 10.21 infers that although there are problems, the road is capable of taking an increased traffic flow, and suggests as mitigation that the route via Batterley Drove and Verwood is taken in order to access Wimborne – resulting in much longer distances and travel time, increasing pollution and carbon emissions.

Route 2. B3078 and Batterley Drove which commences at Cripplestyle is a rural road with two 90-degree bends, plus many narrow single width areas and the old bridge over the disused railway line. This description is missing from the TA and TP documents. At 10.23 of the TA the dangerous double S bends are mentioned – but driver error is evidenced as the reason for collisions, not the unsafe nature of the road.

Route 3. Harbridge Drove towards Ringwood is a C road, and is used by gravel and landfill HGVs servicing Hamer Warren Quarry. Two such vehicles (32tons) cannot pass on this route in many places resulting in destruction of the verges – see photos below.





This is totally at odds with the information supplied in the TA 10.6 to 10.11 as the OS mapping used is unreliable in replicating the actual road conditions. Although future works to overcome this are intimated by way of road widening para 5.18 of the Planning Statement and 10.9 of the TA – it is not acceptable to have this as a planning condition. There is no commitment regarding improvements and these are within the benefit of Hampshire County Council, and probably require land purchase in many locations.

Villagers use Kent Lane to access the A338 from Harbridge Drove but this is an extremely rural route that has side lane junctions with poor visibility and narrow single-track sections. The TA and TP documents make no mention of this route.

Route 4. This northbound route is totally omitted from the TA and TP documentation. The lane has two restrictive bridges. The old railway bridge has a height restriction and the Alderholt Mill Bridge both single width and weight restrictions. The onwards route from Sandleheath to Salisbury (A354) has many narrows and blind bends throughout making it unsuitable for increased traffic volumes, particularly in the village of Rockbourne.

It is the pinch points throughout the local road network that impede traffic movement, not the proposed new junctions to access the development site.

B3078 Traffic Flow Data: (Fordingbridge Road, Alderholt) Issued by Dorset Council for 2020/21. Note: Current Dorset Council advice that these flow levels are down by 28% due to Covid-19 effect.

Daily 2020 Vehicle flow volumes. Average 4047 (28% Adjusted 5180)

Annual 2020 Vehicle flows volumes. Average 1,477,155 (28% adjusted 1,890,700)

The trip distribution data para 6.16 onwards of the TA, has been based on the 2011 Census data, but this needs to be re-visited in the light of the most recent 2021 Census data, to give a more relevant overview of the impact such a development will have on the existing village of Alderholt and its surrounding communities.

The statement in the East Dorset Local Plan Adopted January 2002 for Alderholt states:

The immediate area is poorly served by roads. There are no class A roads anywhere near the village. The village currently relies on the recently designated B3078 to connect with Cranborne to the west and Fordingbridge to the north east. C class roads which also serve a number of gravel workings, provide connections to Ringwood to the south.

The vehicular access point on Hillbury Road is put forward as a roundabout on pages 59 and 61 of the DAS. The first paragraph states "...a new roundabout, which has been designed to accommodate the proposed level and type of traffic anticipated, whilst also ensuring that the design is sympathetic to its surroundings and is not overly engineered". Needless to say, this doesn't take account of the proposed site access for the potential Midgham Farm mineral extraction site that has recently been consulted upon re the HMWP Partial Update Regulation 18 Draft Plan. The existing farm entrance, the fourth arm of the roundabout is the access to the minerals site, requiring sufficient room for large HGVs in excess of 32 tons to manoeuvre both into and out of the site. Such a large construction will not be sympathetic to its rural surroundings. This will undoubtedly have an adverse impact on the proposed development site and its proposed access. It should also be noted that to achieve both the roundabout and sight lines, a number of Oak trees along Hillbury Road will have to be removed.

TA para 9.8 to 9.10, it is noted that no mention of Sandleheath Road has been included at the staggered cross roads (Pressey's Corner). Nor does it seem apparent that the impact of the through closure of Ringwood Road has been included in the assessments. There is some mention of queuing at Hillbury Road (9.10), but this is deemed to be acceptable. With the closure of Ringwood Road as a through route, all the traffic from the west wishing to access Ringwood will not travel down the whole length of Station Road and then turn right into Hillbury Road at Pressey's Corner which by its very nature is a dangerous junction, which will lead to queuing in Station Road. The junction is part of two 90 degree bends, has footpath E34/6 and the Chapel at the bottom of Hillbury Road, added to which there are no pavements. Traffic will also be wanting to exit from Sandleheath Road which compounds the inadequacy of the junction to cope with any significant increases in traffic. Local knowledge confirms that Sandleheath Road is used as a route from Verwood to Salisbury – a "rat run" avoiding the main roads – A31 and A338 this also compounds the problem of increased traffic volumes.

Thus, the traffic wanting to go to Ringwood will inevitably take the shortest route (via the Spine Road) all the way through the proposed new development – not a satisfactory solution bearing in mind the number of residents, the adverse impact of air pollution and the volume, size and nature of the through traffic eg CoOp delivery lorries.

At TA 11.13 mention is made of this document addressing the transport issues to meet the draft policy ALD1 of the draft Dorset Council Local Plan in providing a large strategic development in Alderholt. However, on referring to Vol 2 Chapter 18 of the DC Local Plan document, Option 1 was for about 300 new homes and the policy is headed –

ALD1: Small scale expansion on land north of Ringwood Road.

- 1. Land north of Ringwood Road is suggested as an option for the limited growth of Alderholt
- 2. The development should:
 - Take the form of two linked neighbourhoods, both served by the main vehicular access off Hillbury Road
 - Include an expansion and improvement of the existing recreation ground and a network of linked footpaths and cycleways
 - Be designed so that new homes front onto the recreation ground (and any extension) and front onto Hillbury Road; and
 - Include 0.25hectares of employment land and community facilities to be served off the main access road.

This potential large-scale development more than doubling the size of Alderholt bears no relationship to draft policy ALD1.

Finally, reference is made to Migham Lane this rural lane should be referred to a Lomer Lane.

Pedestrian Movement Much is made of the Bridleway E34/10 from Blackwater Grove to Verwood via Cranborne Common (paras 3.22 TP & 4.33 TA), and the footpaths 090 2/1 and 090 3/1 which link Hillbury Road to Lomer Lane (paras 3.23 to 3.26 TP & 4.31 to 4.33 TA).

Firstly, the requirements of SANGS for any development in Alderholt, required by Natural England, is to mitigate against unnecessary access onto a number of sensitive biodiversity sites which have national and international statutory designation.

Cranborne Common SPA, SAC, Ramsar and SSSI is designated for containing heathland and acidic grassland and the TP and TA documents promote the accessing of these sites via the bridleway E34/10 and forest tracks. Such activity will also extend to the Verwood Heaths SSSI (SPA and SAC). This increased activity will be detrimental to the wildlife, ecosystems and biodiversity within Cranborne Common.

With reference to the footpaths, the photos particularly Nos 7 & 8 of the TP were taken during the long hot summer and don't reflect the wetter periods, as shown by the comparable pictures below: -





TP 3.27, TA 4.16 and figure 10, indicate a number of pedestrian access points. It should be noted that these are onto privately owned land with public access.

Other Issues

Flooding Whilst responding to the HMWP Partial Update Regulation 18 Draft Plan consultation in January 2023, flooding and surface water was of great concern as shown by the photos of Harbridge Drove, and Drove End junction (Ringwood Road/Hillbury Road & Harbridge Drove).





Flooding at Harbridge Drove and Drove End Junction



This flooded field to the west of Hillbury Road is part of the proposed development site.

In light of this, has a strong enough assessment been made by the developer, to ensure flooding is not exacerbated, but actually reduced?

The Environmental Statement – Technical Appendix 11.1 4.6.2 & 4.6.3 state that "the site is above a Secondary A aquifer, that the ground water vulnerability for the site is medium to high, and that as the ground water levels beneath the site are unknown, further winter groundwater monitoring is required". However, the suggestion that this is left to the reserved matters stage or discharge of conditions is totally unacceptable as the monitoring needs to extend over a 1 year period, due to the uncertainty of our weather patterns at present, changes to intensity, duration and times of heavy rainfall and storm events. The table below shows the variability of rainfall.

Rainfall data (mm)

	2018	2019	2020	2021	2022	2023
J	76.4	40.7	109.0	94.4	31.6	114.2
F	42.4	55.5	130.6	75.6	70.0	12.2
M	148.3	80.0	54.6	37.0	54.0	122.6
A	75.4	54.0	51.8	12.8	26.8	
M	39.6	37.0	0.2	106.4	57.0	
J	0.4	74.4	59.6	83.8	48.2	
J	27.2	34.4	29.8	104.8	0.0	
A	64.0	43.4	103.4	21.2	15.4	
S	42.8	125.0	36.0	41.8	67.8	
О	44.8	135.6	170.8	141.6	82.6	
N	124.0	113.8	65.2	5.6	204.4	
D	139.4	144.4	140.4	84.0	110.6	
Total	824.7	938.2	950.8	809.0	768.0	

¹ https://www.metoffice.gov.uk/pub/data/weather/uk/climate/stationdata/hurndata.txt

It should also be noted that the development site in application 3/16/1446/OUT will also drain towards this site. Has the attenuation pond/basin 2 been adequately sized to meet this potential flood risk to third party land downstream?

Ecology Page 27 of DAS states that "the site is within a diverse and ecologically important landscape" and goes on to list all the nature conservation designations in close proximity. Such a large development i.e., 120% greater than the existing village will undoubtedly have an adverse impact on the environment particularly during the construction phases.

The East SANG on the Indicative Masterplan is unacceptable, doesn't comply with SANG Guidelines in that 2 major roads go through it, it is next to the proposed industrial site, and opposite a potential minerals' extraction and infill site.

The Indicative Masterplan and Masterplan Overview both show the potential 6.4 hectares of solar array mentioned at 3.10 (PS) this together with the existing solar farm at Blackwater Drove, constitutes a block of development which will not only have an adverse landscape impact but will to a great extent act as a barrier dividing the proposed West SANG from Cranborne Common resulting in a detrimental impact on the connectivity of biodiversity between the two locations.

Any new planting must exclude invasive species and any that could compromise existing local biodiversity, particularly Cranborne Common, and those that are known to be prone to disease.

Climate Change In this rural location with no public transport or easy connectivity resulting in a heavy reliance on the car for transport is at odds with the increasing need to meet the local and national climate change targets. Dorset having declared its own Climate Emergency and created its vision.

The calculations below show the environmental impact of commuting from this site and the requirement of 2,511.38 acres of new woodland required to offset this per year.

	- 4			
	and convers		Source	
		1 (11)	Internal Compositor	
	le	1.61km	Internet Converter	
	n	907.18kg	Internet Converter	
	on	4.55 I	Internet Converter	
dw	0	ellings	From Dudsbury outline Plan	
adu		ılts per dwelling	Assumption	
g d		lays per year	365 days minus weekends and 4 weeks holiday	
t to	3	Salisbury (km)	Google Maps	
B		ournemouth (km)	Google Maps	
cor	1 A	nsumption (km per I)	Personal Use	Based on 6
2 er	B A	missions (g per km)	www.cars-data.com	reg VW Go TSI
	C	ons per acre of new odland	RICS	
	res Per Hou			
	nmutes	Km		
		Litres of fuel		
		grams of CO2	(12.84 kg)	
	mmutes	Km		
		Litres of fuel		
)	3	grams of CO2	(3,350.40 kg)	

1 days commutes	193,120	Km		
	10,104.32	Litres of fuel		
	21,822,560.00	grams of CO2	(21,822.56 kg)	
1 years commutes	50,404,320.00	Km		
	17,177,335.64	Litres of fuel		
	5,695,688,160.00	grams of CO2	(5,695,688.16 kg)	
			(6,278.45 tons)	
2.51	1.38 acres of new w	oodland required to	o offset this	

Drainage Page 31 of the DAS gives a SUDS overview and mentions Wessex Water. As Alderholt lies within the catchment of the River Avon Special Area of Conservation (Salisbury to Christchurch) any development would have an adverse impact due to the potential eutrophication of the river by increased phosphate levels as a result of development. The Sustainability Appraisal for Alderholt (pages 145 and 146 – part of the Dorset Council Local Plan Consultation March 2021) cite this issue recommending that any new development must be phosphate and nitrogen neutral. We understand Wessex Water are very concerned about the Fordingbridge developments currently underway which will create maximum capacity on the sewage plant system, without even considering any increased harmful impact further development in Alderholt would have.

Vision of self-containment – the "15-minute neighbourhood principal" Page 59 of the DAS, and TA 5.12 aspire to ensure Alderholt including the proposed new development meets this target. However, much of the "vision" facilities are not achievable nor sustainable without a far greater population and financial commitment from hard pressed Local Authorities. Fordingbridge although expanding has seen a steady decline in retail and other services ie difficulty in getting an NHS dentist, closure of shoe repairers, lack of clothing retailers, we believe that the self-containment of Alderholt is unrealistic. There will be a greater number of car journeys not only within the expanded Alderholt where people use the car for trips greater than 400m, but with the level of employment only being in the range of 10% to 20% of the increased population, the result will be many more outward commuting journeys. This does not reflect a "15-minute neighbourhood".

Other issues raised are the ability to satisfactorily Police such a large development, and in view of the rural road network, how are the emergency vehicles ie more call outs with a more than ad doubling of the village size, be able to access Alderholt in a timely manner?

Developing Neighbourhood Plan (NP) In March 2019 Alderholt became a designated Neighbourhood Plan Area, and subsequently we have been working on producing a NP. The basis for this has been to identify the actual housing need for Alderholt and to translate this into the number of dwellings required over an anticipated 12-year plan period, based on current data. See attached "Housing Target Paper" 9 March 2023.

Conclusions

The Parish Council strongly objects to this application as it outside the village envelope and as such is contrary to the existing East Dorset Core Strategy and Local Plan Policies.

This conclusion is reached based on the above considerations, and that in the 2017 Alderholt residents survey that garnered 460 responses, only a small proportion of residents (10%) considered that over 200 dwellings would be appropriate, with this response being reflected in the later 2019 household survey. Added to this, the advancing Neighbourhood Plan is being based on the anticipated actual need for housing in Alderholt.

Ref: GL1.6

Appeal Ref:- APP/D1265/W/23/3336518

Wildlife species noted on land along Ringwood Road – Alderholt

Hi Nicky,

Thank you for replying, we are happy to share the list we have compiled. Chris Packham urged our son to do all we can to protect the wildlife around us. He even said "every last field matters now". We agree! We have had a look online at the British Trust for Ornithology and the Wildlife and Countryside Act 1981 to find the information on the species that are either under protected status or are on the red and amber conservation status. Some are rather surprising but are apparently in rapid decline and mostly due to loss of habitat.

According to Wildlife and Countryside Act 1981 and www.bto.org:

Bird Name	Schedule 1 species Protected Status
Red Kite	Yes
Redwings	Yes

www.bto.org Conservation Status:

Bird Name	Conservation Status
Lesser Spotted Woodpecker	Red
Lapwing	Red
House Martin	Red
Starling	Red
Mistle Thrush	Red
House Sparrow	Red
Song Thrush	Amber
Tawny Owl	Amber
Sparrowhawk	Amber
Rook	Amber
Wren	Amber
Redwings	Amber
Dunnock	Amber

	Protected Status Wildlife and Countryside Act 1981
Bats	Yes

Aside from the daily deer, foxes, pheasants we have bats every day when they are not in hibernation.

Our exhaustive bird list from the last 14 months is as follows:

House Sparrow	Egyptian Geese	Redwings
Blue Tit	Waxwing	Song Thrush
Greater Tit	Chaffinch	Buzzards

Robins	Goldfinch	Red Kites
Wrens	Mistle Thrush	Dunnock
Blackbird	Lapwings	Collared Doves
Heron	Gulls	Terns
Pigeons	Crows	Rooks
House Martins	Lesser Spotted Woodpeckers	Sparrowhawks
Song Thrush	Starlings	Tawny Owl

We hope this information will be of some use to you and will show the vast amount of wildlife and how crucial it is to maintain the habitat around us.

Many thanks and best wishes,

----- Original Message -----

From "Alderholt Parish Council" < clerk@alderholtparishcouncil.gov.uk

Date 19/03/2024 13:34:00

Subject RE: Dudsbury homes appeal

Dear

Thank you so much for your email and apologies for the delay in replying.

I was quite interested to read your son had received a response from Chris Packham and the list of wildlife and birds you have collated especially the rare and protected species. This sort of information might be quite useful to assist the Council in its argument against the development and I was wondering if you would be willing to share it.

With regards to the points you have highlighted about the objections you and many others have raised, the state of the roads and the other houses already being built in Alderholt, these will hopefully all be taken into account.

Kind Regards

Nicky Ashton

Clerk & RFO to Alderholt Parish Council Parish

Sent: Thursday, March 7, 2024 1:16 PM

To: Alderholt Parish Council <<u>clerk@alderholtparishcouncil.gov.uk</u>>

Subject: Dudsbury homes appeal

Hi,

We want to send our thanks to you for the action you are taking to stand against the awful Dudsbury Homes proposal. I am hoping that the crowfunding will enable you to push forward with this.

We also want to share how troubled we are about the plans. We moved to Alderholt just under 2 years ago with our 2 children. We moved out of a very busy area in Bournemouth in the hope for a

quieter, better quality life for us all, but especially for our children. We home educate and spend a huge amount of our time learning outdoors, and having so much space around has been ideal. Our son has a particular passion for wildlife and nature. He received a response from Chris Packham encouraging the need to protect areas like this, and doing what we can to do so.

Our home, should the plans be approved, will be one of the houses on Ringwood Road that will be ruined by this proposal. We overlook the farmers' fields, and should homes be built there, we will be totally overshadowed by the houses, blocking out a lot of our light as our house sits lower down. The noise disruption and pollution from building works will directly impact our day to day lives as we are based from home for not only our lives but also our children's education.

Since we moved, we have collated a rather large list of wildlife and birds that are seen almost daily in the field and our garden, many of which are rare and protected species. Migrating birds also use the field. This will all be totally destroyed if the plans go ahead. The rest of our children's childhood will be spent watching the wildlife around them being destroyed, and they will be surrounded by destruction. Built-up Bournemouth is suddenly seeming to loom on our horizon again.

It would also be remiss not to mention the awful state of the roads locally and the huge increase already from the new build estate currently being done on Ringwood Road. We have already had water outages for hours, and the road is falling to pieces even more. The lorry drivers are very aggressive on the road and outright dangerous.

When we sent in our objections to this plan originally we did state these points and many more, however, we are concerned that now this is going to appeal ours and many other people's objections will fall to the wayside.

Is it known if there will be any impact statements provided in the appeal, or will our previous objections be read? Will this appeal take into account the houses currently being built in Alderholt having to take out the cheaper housing for costs, or the empty new builds still littering Fordingbridge and Verwood?

It certainly feels like a David and Goliath battle, and we really do thank you for supporting us small folks in Alderholt against the very well funded giants of Dudsbury Homes. We don't know if sharing vs with you in this email will help in any way or if you have heard it all already f

our views with you in this email will help in any way or if you have heard it all already from many
others but we thank you for taking the time to read this and we wish you and Alderholt as a small
village all the best. May this giant be defeated.
Kind regards,

Of Ringwood Road

Get BlueMail for Android

Comment from one resident affected by the proposed development taken from the LPA planning portal regarding this application 23/01166

"I have lived here all my life and attended nursery and first school in the village. The ethos of the village is rural and personal and I feel it's vital that should remain. I own one of two livery businesses along Ringwood Road and these are valuable in a rural area but this proposal would end my business in favour of new. Increased traffic, massive disruption and misery would be the fallout. Serious effects on wildlife and on climate change. As a young person I strongly feel this proposal is wrong for Alderholt's future.





"The little green minibus"

Summary of our **Alderholt** services <<< available to all residents >>>

OPlusBus: our weekly bookable services for registered members:

Tuesdays to Salisbury (via Fordingbridge)

Wednesdays to Ringwood (via Verwood)

Thursdays to BlandfordFridays to Wimborne

Bus pass accepted. Return fare: Adults £8 (Child under 19, £4/Child under 7 accompanied, Free)

PlusBus Shuttle New trial service from February 2024

Wednesdays to Fordingbridge

Available to registered *PlusBus* members only. To register, see contact details below. No booking required. Hail-and-Ride service available through Alderholt only. Bus pass accepted. Contactless payments accepted.

Single Cash Fares: Adult £2. Child (under 19) £1. Child (under 7 accompanied) Free.

Shuttle Service supported by Alderholt Parish Council.

Alderholt (Co-op) dep	0915	0950	1030	1105	1205	1240	1320	1355
Alderholt (Chapel)	0920	0955	1035	1110	1210	1245	1325	1400
Fordingbridge	0928	1003	1043	1118	1218	1253	1333	1408
Surgery*								
Fordingbridge	0931	1006	1046	1121	1221	1256	1336	1411
Salisbury Street arr								
Fordingbridge	0940	1020	1055	1155	1230	1310	1345	1425
Salisbury Street dep								
Alderholt (Co-op) arr	0950	1031	1105	1205	1240	1320	1355	1435 [†]

^{*}On request only. [†]The last service continues onto Earlswood Dr, Birchwood Dr and Hillbury Rd



Full details of all our Community Transport Services can be found at www.ectcharity.co.uk Click on the Dorset link.

Alderholt Parish Council

To:

Councillor Gina Logan

Tue 14/05/2024 09:37

Flagged

Flagged
Start reply with:
Thanks for sharing!Unbelievable!Interesting.
Hi Gina,

This is the response from planning about development in Wimborne

With 1036 houses in the last 5 years and an estimated 829 in the next 5 years, that surely has to impact on the intake for QE.

Best Regards

Kerry

Mrs Kerry Brooker Assistant Clerk Alderholt Parish Council

Tel: 01425 657587

www.alderholtparishcouncil.gov.uk

Office Telephone Hours 9.30am -1.00pm Mondays, Tuesdays and Thursdays Parish Office, 1 Station Road, Alderholt, Fordingbridge, Hants, SP6 3RB

From: Christopher Lee <christopher.lee@dorsetcouncil.gov.uk>

Sent: Tuesday, May 14, 2024 9:24 AM

To: Alderholt Parish Council <clerk@alderholtparishcouncil.gov.uk>

Cc: Planning East <planningeast@dorsetcouncil.gov.uk>

Subject: RE: Planning numbers WImborne

Dear Kerry

Your email has been forwarded to the Planning Policy team for a response. Please see below our records of housing completions over the last five years at Wimborne and Colehill, and expected housing delivery for this area over the next five years. The expected future delivery is a best estimate, based on extant planning permissions, and is drawn from the current published housing land supply report for the area.

		Comple	etions past	5 years		Estimated completions over next 5 years				
Source	2018/19	2019/20	2020/21	2021/22	2022/23	2023/24	2024/25	2025/26	2026/27	2027/28
Permissions MINOR sites	18	34	25	21	12	28	6	45	2	0
Permissions MAJOR sites	52	203	264	223	184	194	214	186	85	69
Total	70	237	289	244	196	222	220	231	87	69

Please let me know if you have any questions.

Kind regards

Christopher Lee
Planning Policy Officer
Economic Growth and Infrastructure
Dorset Council

01305 252368 dorsetcouncil.gov.uk









From: Alderholt Parish Council < clerk@alderholtparishcouncil.gov.uk

Sent: Monday, May 13, 2024 10:52 AM

To: Planning East < planningeast@dorsetcouncil.gov.uk >

Subject: Planning numbers WImborne

Dear Planning Team,

Currently Alderholt Parish Council is working on a submission for a Planning Appeal Inquiry.

Would it be possible to get an idea from yourselves of housing numbers recently built and due to be built in Wimborne?

Best Regards

Kerry

Mrs Kerry Brooker Assistant Clerk Alderholt Parish Council

Tel: 01425 657587

www.alderholtparishcouncil.gov.uk

Office Telephone Hours 9.30am -1.00pm Mondays, Tuesdays and Thursdays Parish Office, 1 Station Road, Alderholt, Fordingbridge, Hants, SP6 3RB

This e-mail and any files transmitted with it are intended solely for the use of the individual or entity to whom they are addressed. It may contain unclassified but sensitive or protectively marked material and should be handled accordingly. Unless you are the named addressee (or authorised to receive it for the addressee) you may not copy or use it, or disclose it to anyone else. If you have received this transmission in error please notify the sender immediately. All traffic may be subject to recording and/or monitoring in accordance with relevant legislation. Any views expressed in this message are those of the individual sender, except where the sender specifies and with authority, states them to be the views of Dorset Council. Dorset Council does not accept service of documents by fax or other electronic means. Virus checking: Whilst all reasonable steps have been taken to ensure that this electronic communication and its attachments whether encoded, encrypted or otherwise supplied are free from computer viruses, Dorset Council accepts no liability in respect of any loss, cost, damage or expense suffered as a result of accessing this message or any of its attachments. For information on how Dorset Council processes your information, please see www.dorsetcouncil.gov.uk/data-protection

Fordingbridge Town Council - Planning Applications from 2020

20/11469 | Erection of **64 dwellings**, change of use of land for Alternative Natural Recreational Greenspace, new accesses onto Whitsbury Road, and all necessary on-site infrastructure | LAND AT TINKERS CROSS, WHITSBURY ROAD, TINKERS CROSS, FORDINGBRIDGE SP6 1NQ (NB: SUBJECT TO LEGAL AGREEMENT)

20/10228 | Construction of **63 dwellings**, creation of new access, parking, landscaping, open space and associated works, following demolition of existing buildings | Land at BURGATE ACRES, SALISBURY ROAD, BURGATE, FORDINGBRIDGE SP6 1LX (NB: SUBJECT TO LEGAL AGREEMENT)

23/10316 | Application for full planning permission to **provide 198 dwellings** (including affordable housing provision), new pedestrian and cycle routes, landscaping, parking, public open space, Alternative Natural Recreational Greenspace, improvement of existing access, drainage and all other necessary on site infrastructure; and demolition of former outbuildings and agricultural buildings. (AMENDED REASON TO ADVERTISE) | SS16 LAND NORTH OF, STATION ROAD, FORDINGBRIDGE SP6 1JW (NB: PROPOSED LEGAL AGREEMENT)

21/10052 | Residential development and change of use of land to Alternative Natural Recreational Greenspace and all other necessary on-site infrastructure (Outline planning application all matters reserved except means of access only in relation to a new point of vehicular access into the site) | LAND TO WEST OF, WHITSBURY ROAD, FORDINGBRIDGE (Total of approx. **342 dwellings**.)

21/11237 | Hybrid planning application comprising: Outline planning application (all matters reserved except means of access only in relation to new points of vehicular access into the site) for residential development and change of use of land to Alternative Natural Recreational Greenspace, together with a community hub (to comprise a mix of some or all of; local food retail, local non-food retail, community use and business use) and all other necessary on-site infrastructure. Full planning application for the first phase of development comprising 112 dwellings, public open space, Alternative Natural Recreational Greenspace, surface water attenuation and all other necessary on site infrastructure | LAND WEST OF BURGATE, SALISBURY STREET, FORDINGBRIDGE SP6 1LX (Total of approx. 404 dwellings.)

22/11268 | Hybrid Application ? (Outline) Development of Land Comprising the Erection of 41 Dwellings, Demolition and Removal of Redundant Agricultural Structures, Works to Access, Landscaping and Provision of Public Open Space/ANRG, and (Full) Conversion and Extension of an Existing Building to form 4 flats and Erection of a further Block of 8 Flatted Units (53 Dwellings Total) | SS18 MIDDLE BURGATE HOUSE, SALISBURY ROAD, BURGATE, FORDINGBRIDGE SP6 1LX

Total number of dwellings from the above list 1124

Ashford Road- Email from a resident

Hi Gina,

FYI Ashford Road is heavily potholed/poorly repaired at the moment. Traffic when diverted from the Bowerwood Rd or as happened a couple of weeks ago from the route through Sandleheath, does not use the official signed alternative route, majority of traffic uses Ashford Rd as a cut through, so it might be worth going down Ashford Rd to point out the unsuitability of this road.

It is mentioned as a route for cyclists but any cyclist would be taking their life in their hands due to the narrowness of the road, the poor upkeep (I report it all the time but being a minor road it rarely gets any attention from HCC) and the blind bends in the road. I've travelled this road at least 4-6 times a day for the last 10 years and can count on my fingers the number of cyclists I have seen using it!

Best Regards

The photos below (taken May 2024) show the junction of Ashford Road with Bowerwood Road which is at the top of the hill and has blind corners to both right and left, making it particularly unsafe when exiting Ashford Road.







The final picture on the left shows the terrible road surface that typifies much of Ashford Road – rendering it vey unsafe for cyclists.

Received email regarding lack of Dementia Support in Alderholt

From:

Sent: Friday, January 6, 2023 3:32:49 PM

To: Councillor Adrian Hibberd < Councillor AHibberd @alderholtparishcouncil.gov.uk >

Subject: Dementia Support Alderholt

Dear Councillor Hibberd

I am sure you will be as surprised as I was, when I found out that the residents of Alderholt, diagnosed with Dementia, could not access professional advice from the Counties Nominated body Help & Care. The commissioning body appears to have taken the view that as Alderholt is served by the Fordingbridge Medical Practice then it is Hampshire's responsibility to provide the service, this is Andover Mind.

Andover Mind's commissioning body has taken the view that as the residents of Alderholt pay council tax to Dorset and reside in Dorset, then it is the responsibility of Help & Care! I discovered this when I met an Alderholt resident who had not received any support 2 years after being diagnosed with dementia. I am sure people diagnosed with other terminal conditions will be in the same boat.

May I ask that you raise this with the appropriate body so that this problem can be resolved quickly.

Best wishes.

Avon Valley Dementia Support

From: NHS Dorset Sent: 03 May 2023 16:38

To: AVDC

Cc: Care Team, Customer (NHS Dorset)
Subject: Avon Valley Dementia Care

Dear

Apologies for the late response.

I had a meeting with NHS Hampshire and Andover Mind yesterday. It had been difficult to get a suitable time in the diary for us all to meet.

There had been 2-3 people over the course of 6 months that hadn't been able to receive post diagnostic support from Andover Mind.

I have shared the information below with Andover Mind and they will signpost people to this information to help.

The Leonardo Trust – Support for Carers - The Leonardo Trust – Lean on Leonardo
This service manages a counselling service provided by both BCP and Dorset Council for unpaid carers, the service is free to the carer and links them with a counsellor that can meet their needs. Carers can access up to 6 free sessions of counselling. – Referrals for the Dorset border should be sent to Carers Support Dorset.

Oakley Friends – Dementia Training and support groups

(Business card attached)

An excellent service provided by **Pramalife and the Leonardo Tr**ust. Provides a 10 week course for dementia carers twice yearly

The Course covers various aspects of dementia including professional speakers, topics include:

Medical Aspects

- Alzheimer's Society
- Social Services
- Continence Nurse
- Legal Issues & Benefits
- Occupational Therapy
- Memory Assessment Lifeline

Also meeting for Friendly Support on the Last Wednesday of every month 10.30am to 12noon

Canford Magna Centre, Oakley Lane, BH21 3AF

To book your place please telephone or email The Leonardo Trust:

Tel: 01202 698325

Email: info@leonardotrust.org www.leonardotrust.org

• The next cohort begins in April and I am aware they have around 6 spaces left that they are keen to fill!

Help and Kindness - <u>dementia</u> | <u>support near fordingbridge</u> | <u>Help and Kindness listings for</u> 'dementia' within 10 miles of fordingbridge

A website that provides information on services in Dorset – The link is for dementia services in / near Fordingbridge

Carers Together, Hampshire - <u>Carers Together - Hampshire</u>, <u>Portsmouth and Southampton</u> - <u>Carers Together - Hampshire</u>, <u>Portsmouth and Southampton</u>

The Princess Royal Trust – Carers in Hampshire - <u>The Princess Royal Trust for Carers Hampshire | Homepage (carercentre.com)</u>

The contract for Andover Mind is due for renewal next year and the gap in post diagnostic support will be addressed.

I hope this is of help to you

Many thanks

Being on the Hampshire/Dorset border, many residents attend Fordingbridge Surgery in Hampshire but fall between the gaps in service provision due to living in Dorset but seeking healthcare in Hampshire/Wiltshire as demonstrated by the above emails.



SIMON HOARE MP

NORTH DORSET

HOUSE OF COMMONS LONDON, SW1A 0AA

25th May 2024

Dear Sir / Malon,

Re: APP/D1265/W/23/3336518, Land to the South of Ringwood Road, Alderholt

Before I set out why I believe the Inspectorate should **dismiss** the Appeal I wish to make clear that I do so as the Member of Parliament for North Dorset and not as a Minister at DHLUC.

Dorset Council was right to refuse the application given as it would have a negative and irreparable impact on the Dorset Heathlands Special Protection Area, Dorset Heaths Special Area of Conservation, the New Forest Special Protection and Area and Special Area of Conservation and the River Avon Special Area of Conservation. I have yet been able to deduce what mitigation would, or indeed could, be provided in order to make these significant negatives come within any acceptable and deliverable policy requirement. Refusal on these grounds alone met the test of the then National Planning Policy Framework. Refusal is even more justified now given the recent changes to the NPPF the Government has introduced. These changes are a material consideration and of such weight that I find it perplexing that the Appellant is persisting.

The development proposal is totally out of proportion to the existing boundaries and scale of Alderholt. It would change, in an unacceptable way, the character and heritage of Alderholt which is a village and not a town. Alderholt is advantageously geographically located. For those of working age it is very much a dormitory settlement. For those who have retired an attractive place to call home. The proposal would devalue both. The outline plans for employment opportunities are risible and undeliverable due to the lack of any demand. The proposal would swamp Alderholt rendering it unrecognisable to those who know and love it. It is for this reason that the development is clearly contrary to the settlement hierarchy. I recognise the need for affordable housing to meet local need. However, the Appeal site fails to make an appropriate contribution to affordable housing contrary to Policy LN3 of the Christchurch & East Dorset Local Plan. The viability assessment is flimsy and substandard.

The proposal seeks to create in effect a new town centre. It is dislocated from existing services provided in Alderholt. The application lacks any retail impact assessment or sequential testing and is thus contrary to policy.

The impact on education is unacceptable given that St James First School could not accommodate the additional demand. The Appeal should be dismissed on education grounds.

Likewise, the submitted Transport Assessment is light in robust assessment and appears to be almost totally oblivious to the current operational difficulties of the local road network including the principal routes into Alderholt. The development would create unsustainable levels of additional traffic as well as creating a loss of 'setting' for the Chase and West Wiltshire AONBs.

Working Hard for North Dorset

Westminster: 020 7219 2787 Constituency: 01258 452585

Email: simon.hoare.pp@parliament.uk



The final point I wish to make is that since the application was determined and Appealed, Dorset Council has clearly met its five-year land supply and the pressures for new development have been removed due to the Government's recent changes to the NPPF. Whereas some policy requirements would have to be given lighter weight or partially set aside at Appeal given the Five-Year Land Supply requirements trumped all, that is not the case now. As a result of NPPF revisions full and proper weight needs to be placed on the issues that I, and I know many others including the Parish Council, have raised. The revised NPPF allows for the Appeal to be dismissed. Moreover, the fact that Dorset Council was so concerned by the application that it refused it even when it did not have a 5YLS and revisions to the NPPF had yet to be made, should speak volumes as to why the proposal should not proceed.

My final point. My constituents in Alderholt and I are not NIMBYs. A Neighbourhood Plan is progressing. Proportionate development, which enhances Alderholt, is always welcomed. Delivering housing opportunities for the next generation is a key ambition for so many. This Appeal site is out of proportion, poorly thought through, flimsily supported in its submission documents and falls foul of a range of local and national planning policies most especially the revised NPPF. **The Appeal should be dismissed and as the Member of Parliament I ask that it is.**

SIMON HOARE MP

Member of Parliament for North Dorset